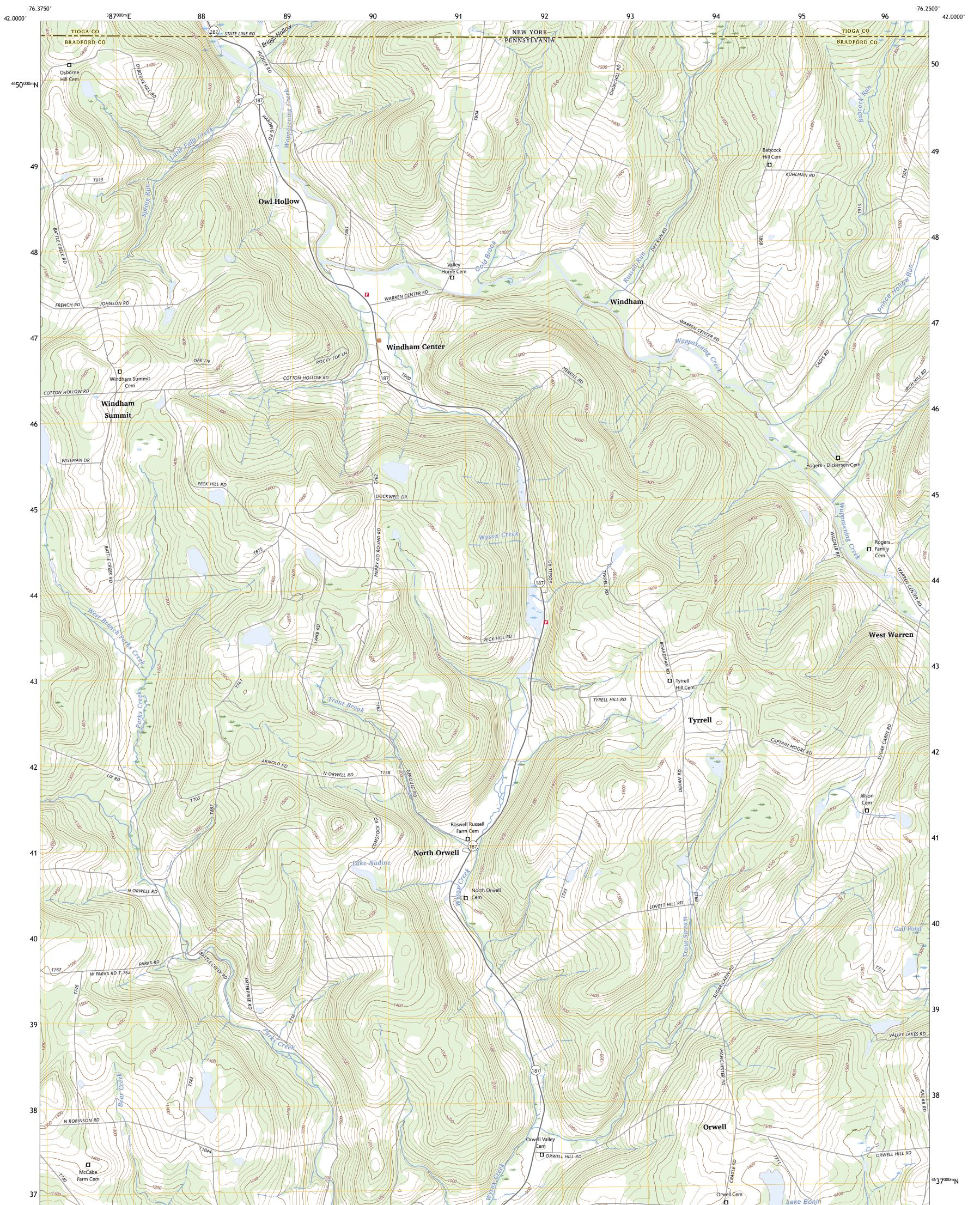
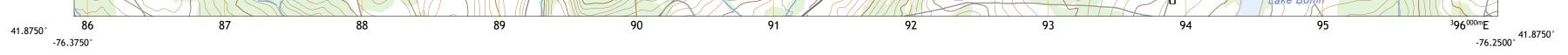


U.S. DEPARTMENT OF THE INTERIOR U.S. GEOLOGICAL SURVEY



WINDHAM QUADRANGLE PENNSYLVANIA - NEW YORK 7.5-MINUTE SERIES





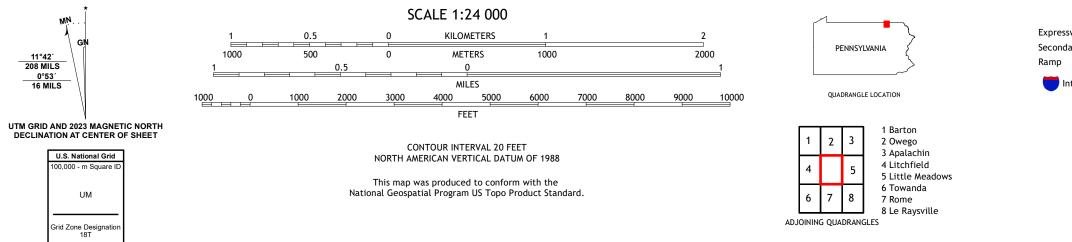
Produced by the United States Geological Survey North American Datum of 1983 (NAD83) World Geodetic System of 1984 (WGS84). Projection and 1 000-meter grid:Universal Transverse Mercator, Zone 18T This map is not a legal document. Boundaries may be generalized for this map scale. Private lands within government reservations may not be shown. Obtain permission before entering private lands.

Imagery.... Roads..... Names.....NAIP, September 2017 - December 2017U.S. Census Bureau, 2016 - 2016GNIS, 1979 - 2022National Hydrography Dataset, 2001 - 2021National Elevation Dataset, 2022Multiple sources; see metadata file 2021 - 2022 Hydrography..... Contours.. Boundaries.... ..FWS National Wetlands Inventory 1976 - 1977 Wetlands....

MŅ.

11°42′ 208 MILS

0°53′ 16 MILS





WINDHAM, PA, NY

2023

