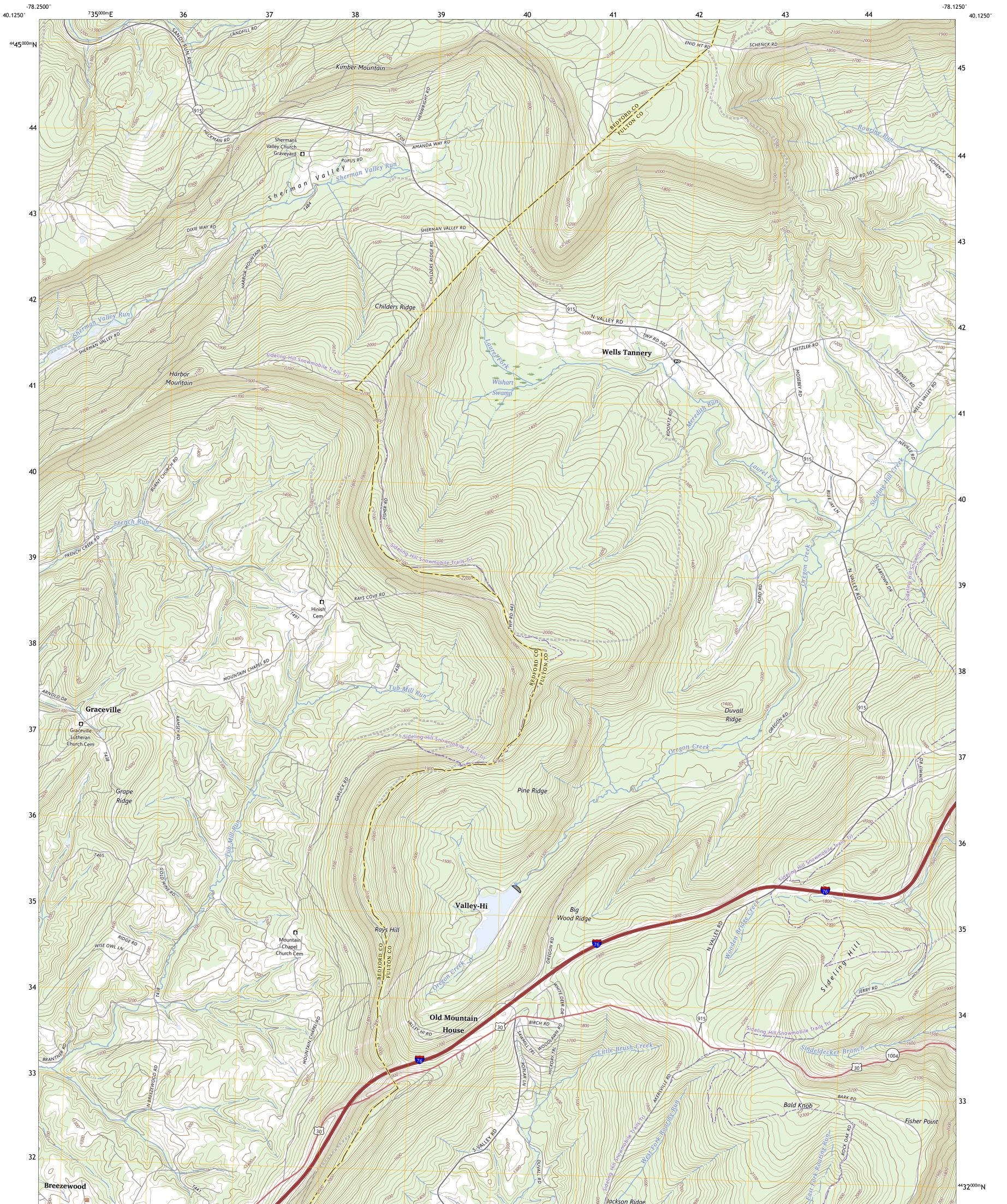
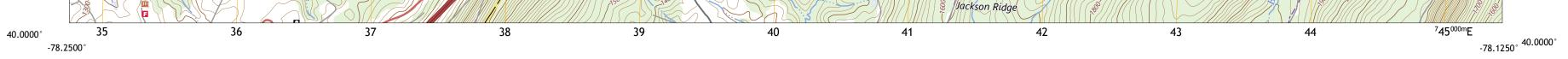


U.S. DEPARTMENT OF THE INTERIOR U.S. GEOLOGICAL SURVEY



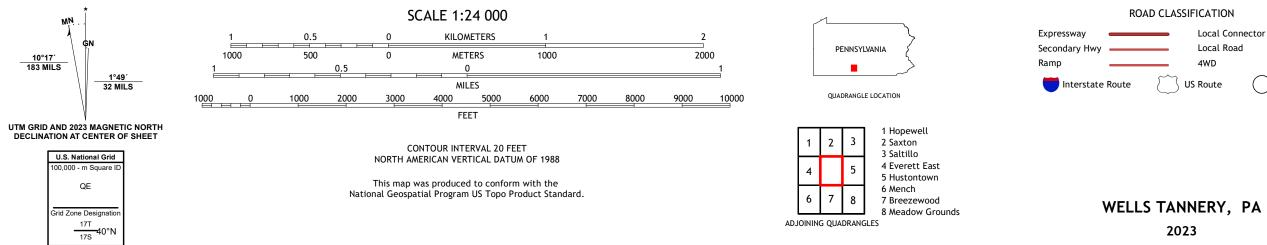
WELLS TANNERY QUADRANGLE PENNSYLVANIA 7.5-MINUTE SERIES





Produced by the United States Geological Survey North American Datum of 1983 (NAD83) World Geodetic System of 1984 (WGS84). Projection and 1 000-meter grid:Universal Transverse Mercator, Zone 17T\17S This map is not a legal document. Boundaries may be generalized for this map scale. Private lands within government reservations may not be shown. Obtain permission before entering private lands.

.....NAIP, October 2017 - December 2017 U.S. Census Bureau, 2016GNIS, 1979 - 2023National Hydrography Dataset, 2001 - 2023National Elevation Dataset, 2022Multiple sources; see metadata file 2021 - 2022 Imagery..... Roads...... Names..... Hydrography..... Contours.. Boundaries.... Inventory 1977 ..FWS National Wetlands Wetlands....





2023

