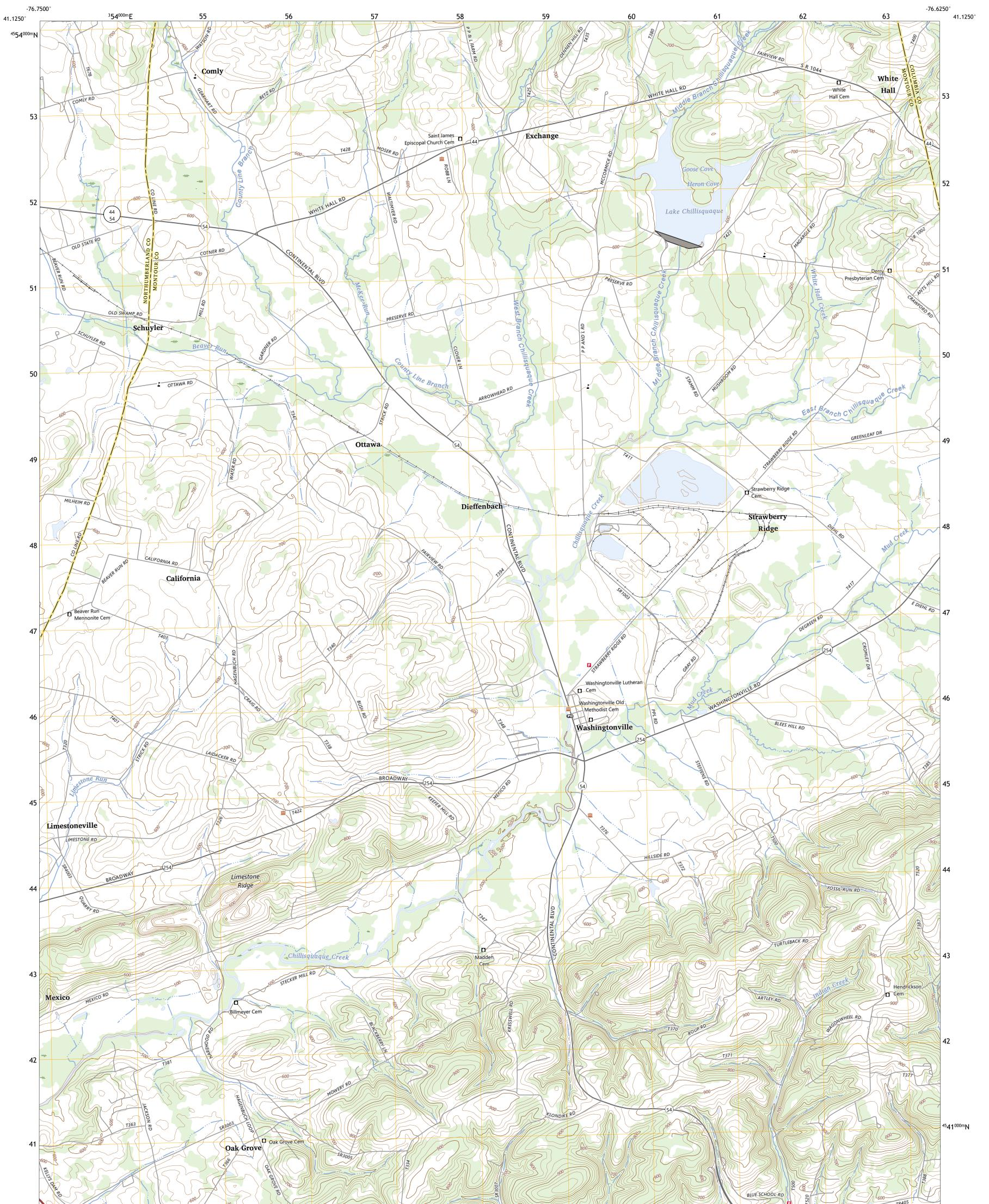



U.S. DEPARTMENT OF THE INTERIOR U.S. GEOLOGICAL SURVEY




WASHINGTONVILLE QUADRANGLE PENNSYLVANIA 7.5-MINUTE SERIES





Produced by the United States Geological Survey North American Datum of 1983 (NAD83) World Geodetic System of 1984 (WGS84). Projection and 1 000-meter grid:Universal Transverse Mercator, Zone 18T This map is not a legal document. Boundaries may be generalized for this map scale. Private lands within government reservations may not be shown. Obtain permission before entering private lands.



MŅ

11°20′ 201 MILS

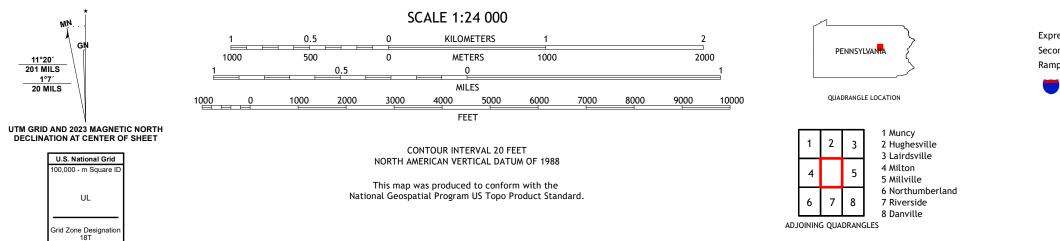
1°7´ 20 MILS

GI

U.S. National Grid 100,000 - m Square ID

UL

Grid Zone Designation 18T





WASHINGTONVILLE, PA

2023

