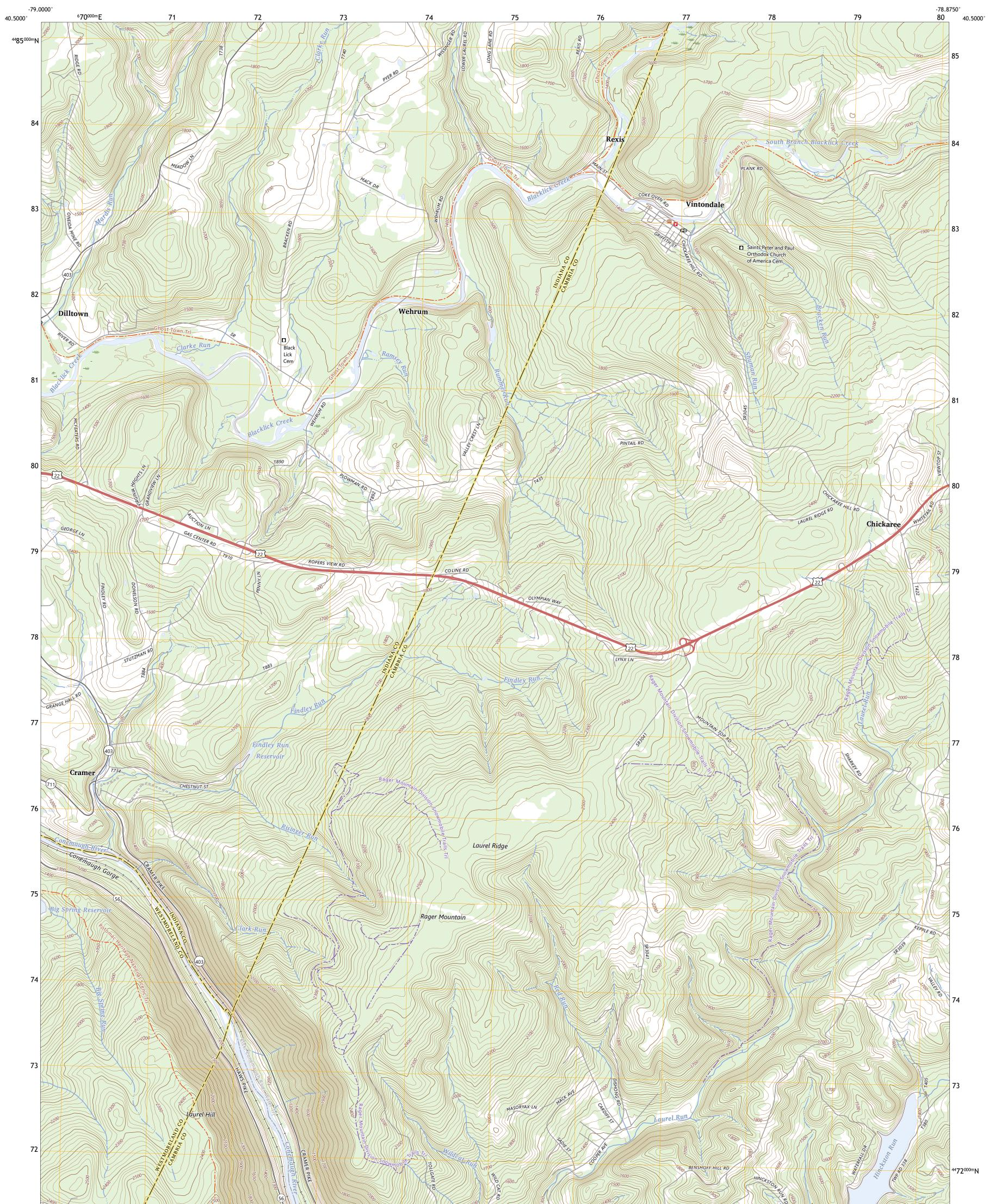
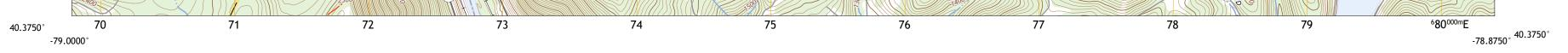


## U.S. DEPARTMENT OF THE INTERIOR U.S. GEOLOGICAL SURVEY



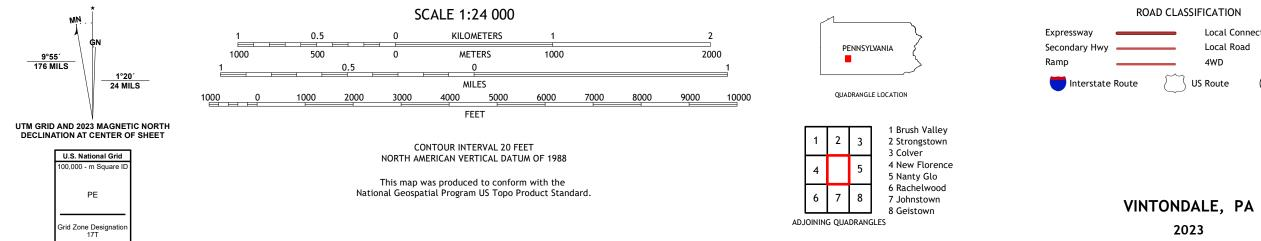
VINTONDALE QUADRANGLE PENNSYLVANIA 7.5-MINUTE SERIES





Produced by the United States Geological Survey North American Datum of 1983 (NAD83) World Geodetic System of 1984 (WGS84). Projection and 1 000-meter grid:Universal Transverse Mercator, Zone 17T This map is not a legal document. Boundaries may be generalized for this map scale. Private lands within government reservations may not be shown. Obtain permission before entering private lands.

.....NAIP, September 2017 - December 2017 U.S. Census Bureau, 2016 ......GNIS, 1979 - 2023 ......National Hydrography Dataset, 2004 - 2022 .....National Elevation Dataset, 2021 .....Multiple sources; see metadata file 2021 - 2022 Imagery..... Roads...... Names..... Hydrography..... Contours..... Boundaries.... Wetlands.... ..FWS National Wetlands Inventory 1977 - 1981



ROAD CLASSIFICATION Local Connector Local Road \_\_\_\_\_ 4WD \_\_\_\_\_ US Route State Route 🛑 Interstate Route

2023

