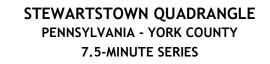
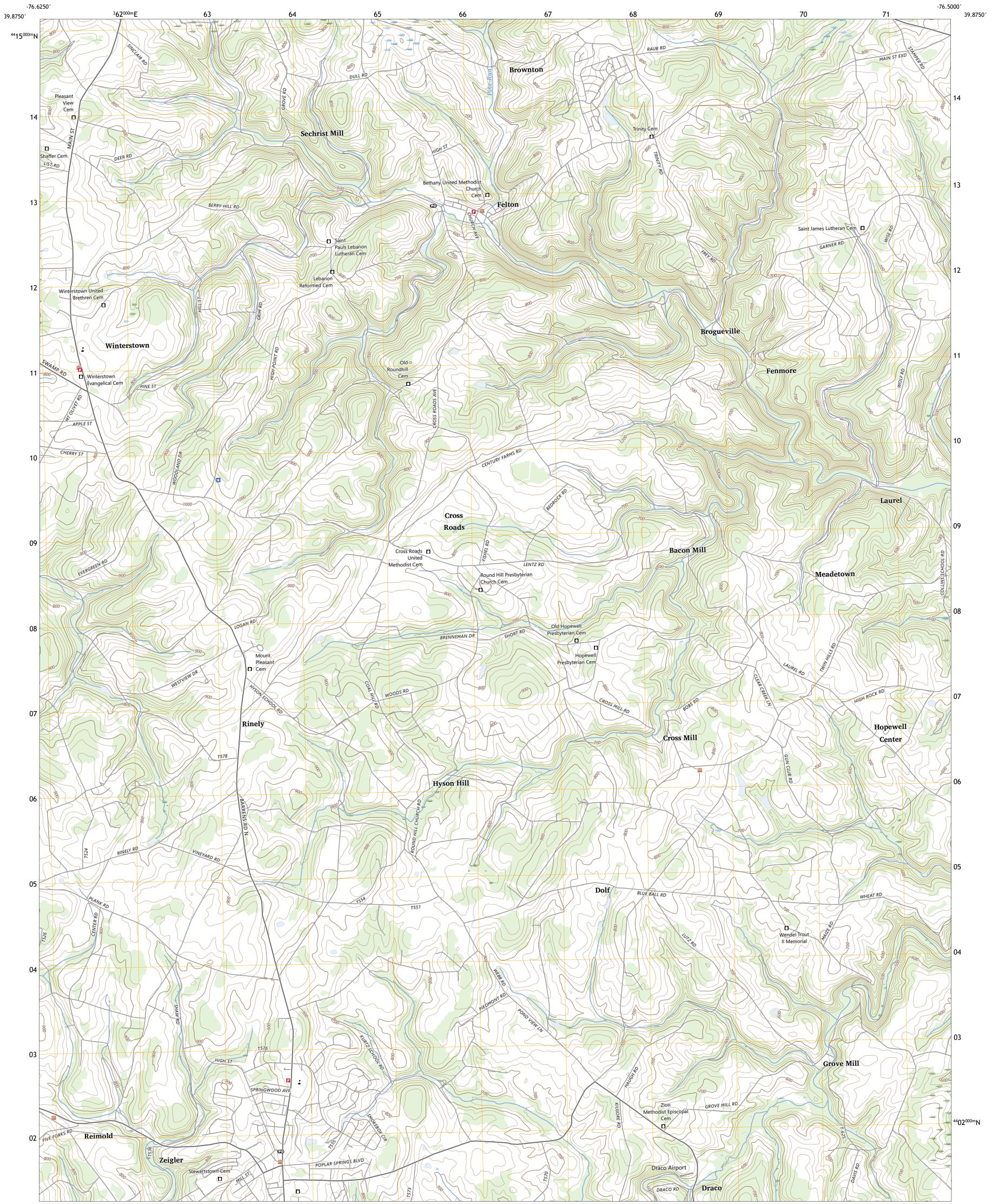
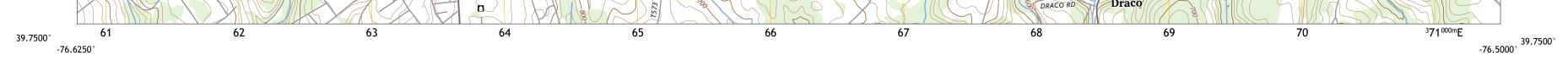


U.S. DEPARTMENT OF THE INTERIOR U.S. GEOLOGICAL SURVEY









Produced by the United States Geological Survey North American Datum of 1983 (NAD83) World Geodetic System of 1984 (WGS84). Projection and 1 000-meter grid:Universal Transverse Mercator, Zone 185 This map is not a legal document. Boundaries may be generalized for this map scale. Private lands within government reservations may not be shown. Obtain permission before entering private lands.

Imagery..... Roads...... Names.....NAIP, May 2017 - December 2017U.S. Census Bureau, 2016 - 2016GNIS, 1979 - 2023 Hydrography......National Hydrography Dataset, 2002 - 2018 Contours.....National Elevation Dataset, 2015 Boundaries.....Multiple sources; see metadata file 2021 - 2022 ...FWS National Wetlands Inventory 1981 - 1999 Wetlands....

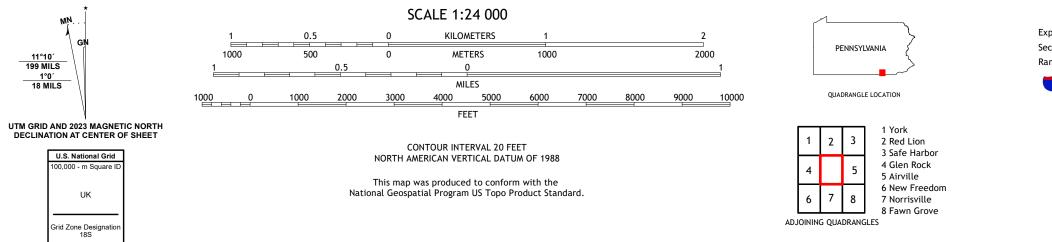
MN

11°10′ 199 MILS

1°0′ 18 MILS

GI

UK



ROAD CLASSIFICATION Expressway Local Connector Local Road Secondary Hwy 🗕 _____ ____ Ramp 4WD _____ US Route State Route Interstate Route

