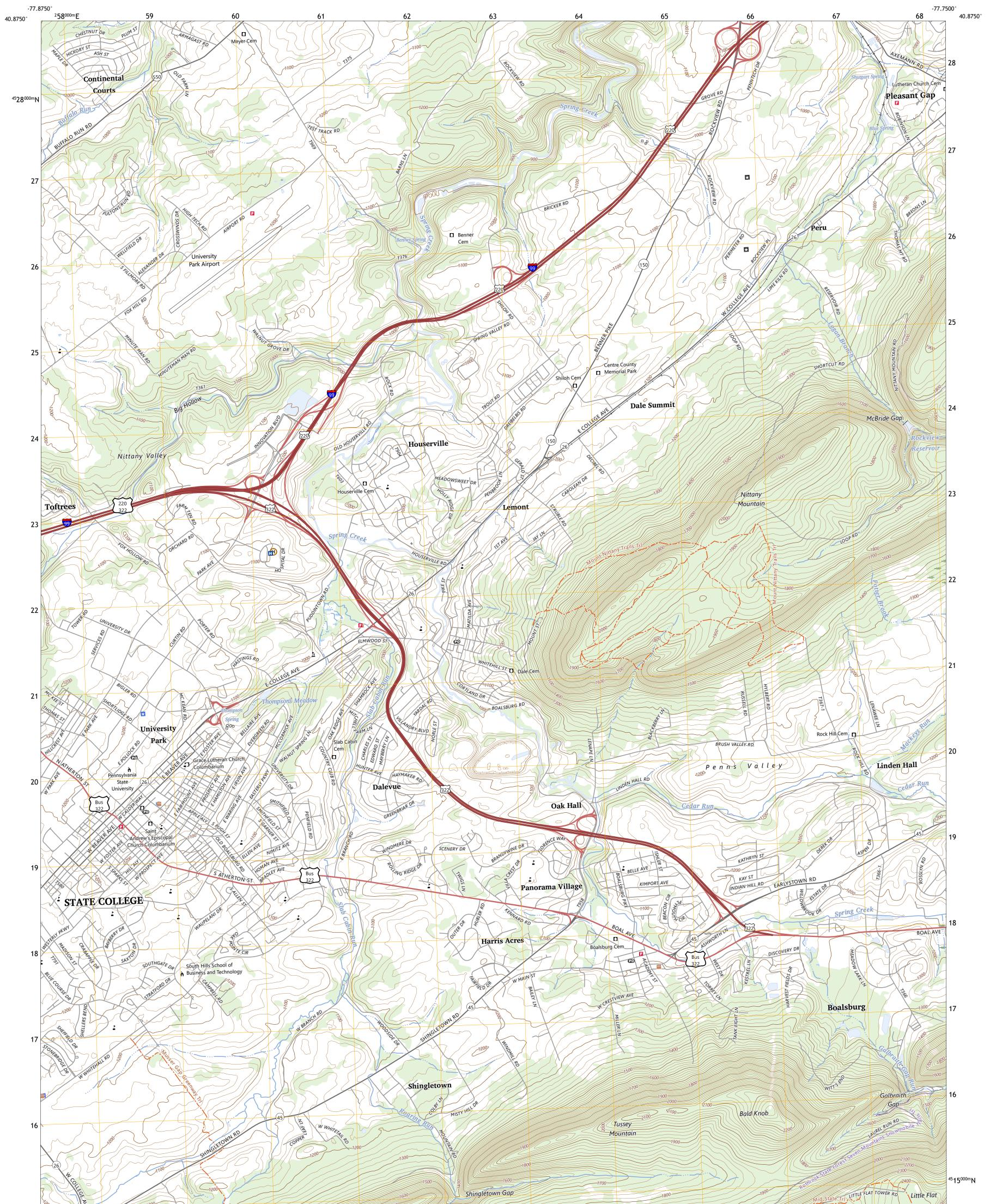


U.S. DEPARTMENT OF THE INTERIOR U.S. GEOLOGICAL SURVEY




STATE COLLEGE QUADRANGLE PENNSYLVANIA - CENTRE COUNTY 7.5-MINUTE SERIES





Produced by the United States Geological Survey North American Datum of 1983 (NAD83) World Geodetic System of 1984 (WGS84). Projection and 1 000-meter grid:Universal Transverse Mercator, Zone 18T This map is not a legal document. Boundaries may be generalized for this map scale. Private lands within government reservations may not be shown. Obtain permission before entering private lands.



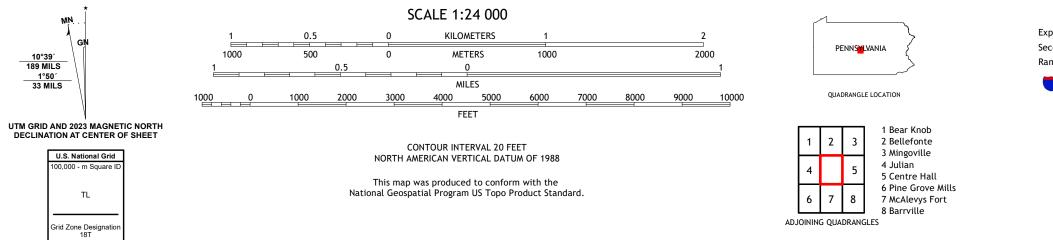
MN

10°39′ 189 MILS

1°50′ 33 MILS

G

TL



ROAD CLASSIFICATION Expressway Local Connector Local Road Secondary Hwy 🗕 _____ Ramp 4WD US Route State Route lnterstate Route

STATE COLLEGE, PA

2023

