


State Route

Wetlands

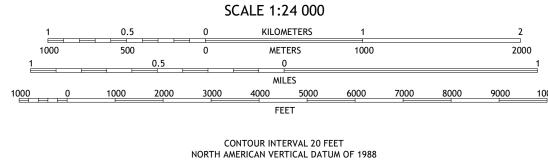
Wetlands...



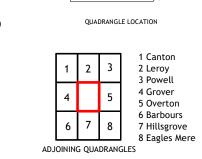
UM

UL

Grid Zone Designation



This map was produced to conform with the National Geospatial Program US Topo Product Standard.



PENNSYLVANIA

Secondary Hwy -

Interstate Route

Ramp

Local Road

4WD

US Route