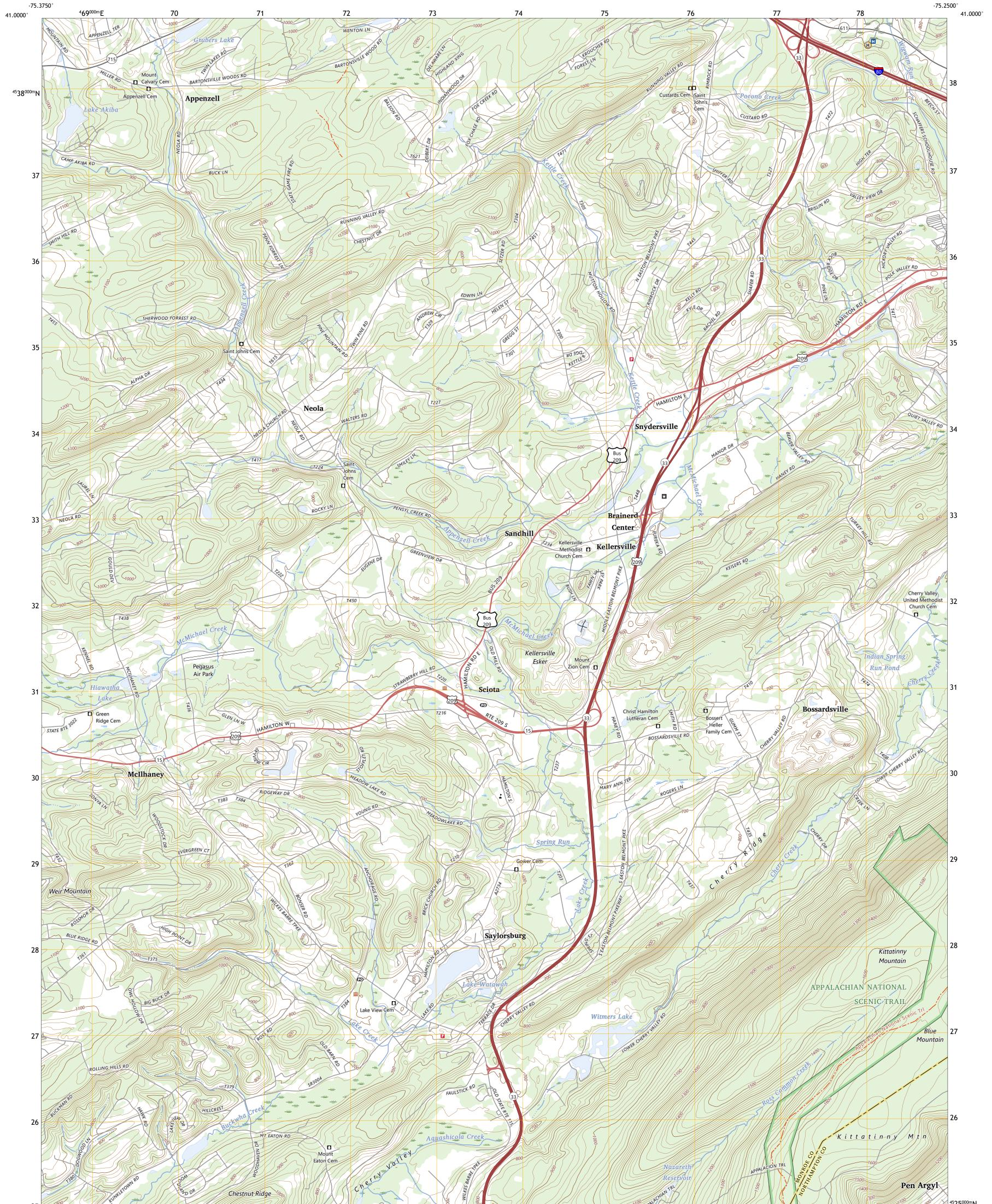


## U.S. DEPARTMENT OF THE INTERIOR U.S. GEOLOGICAL SURVEY




SAYLORSBURG QUADRANGLE PENNSYLVANIA 7.5-MINUTE SERIES



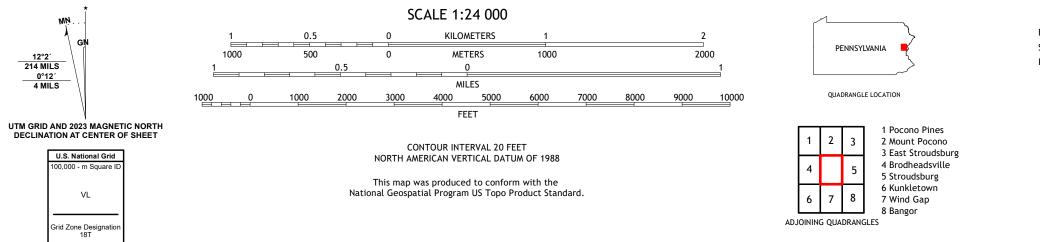


Produced by the United States Geological Survey North American Datum of 1983 (NAD83) World Geodetic System of 1984 (WGS84). Projection and 1 000-meter grid:Universal Transverse Mercator, Zone 18T This map is not a legal document. Boundaries may be generalized for this map scale. Private lands within government reservations may not be shown. Obtain permission before entering private lands.




12°2′ 214 MILS

0°12′ 4 MILS



ROAD CLASSIFICATION Expressway Local Connector Local Road Secondary Hwy 🗕 \_\_\_\_\_ Ramp 4WD US Route State Route lnterstate Route



## NSN. 7 6 4 3 0 1 6 3 9 1 7 9 4 NGAREF NO. U S G S X 2 4 K 4 0 1 3 4