


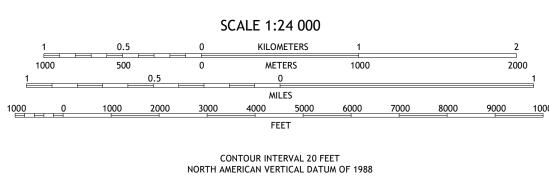
Imagery..... Roads...... Names.....

Boundaries....

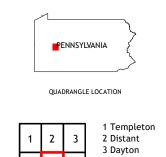
Wetlands....



Grid Zone Designation



This map was produced to conform with the National Geospatial Program US Topo Product Standard.



ADJOINING QUADRANGLES

4 Mosgrove 5 Plumville

6 Whitesburg 7 Elderton

8 Ernest

