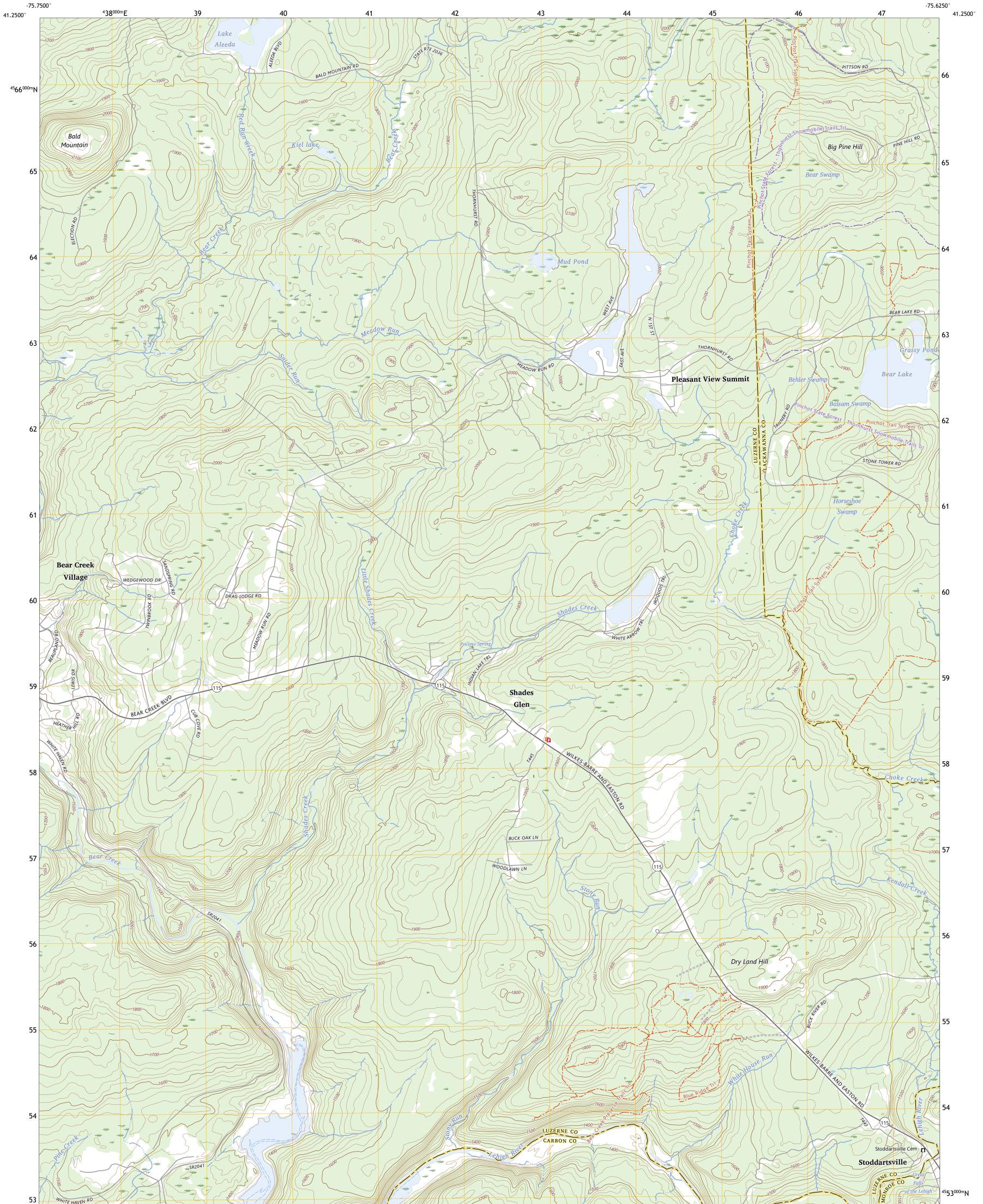


U.S. DEPARTMENT OF THE INTERIOR U.S. GEOLOGICAL SURVEY



PLEASANT VIEW SUMMIT QUADRANGLE PENNSYLVANIA 7.5-MINUTE SERIES





Produced by the United States Geological Survey North American Datum of 1983 (NAD83) World Geodetic System of 1984 (WGS84). Projection and 1 000-meter grid:Universal Transverse Mercator, Zone 18T This map is not a legal document. Boundaries may be generalized for this map scale. Private lands within government reservations may not be shown. Obtain permission before entering private lands.

......NAIP, July 2017 - December 2017U.S. Census Bureau, 2016GNIS, 1979 - 2023Rational Hydrography Dataset, 2001 - 2022National Elevation Dataset, 2022Multiple sources; see metadata file 2021 - 2022 Imagery..... Roads..... Names..... Hydrography..... Contours.... Boundaries.... Inventory 1976 Wetlands.... ..FWS National Wetlands

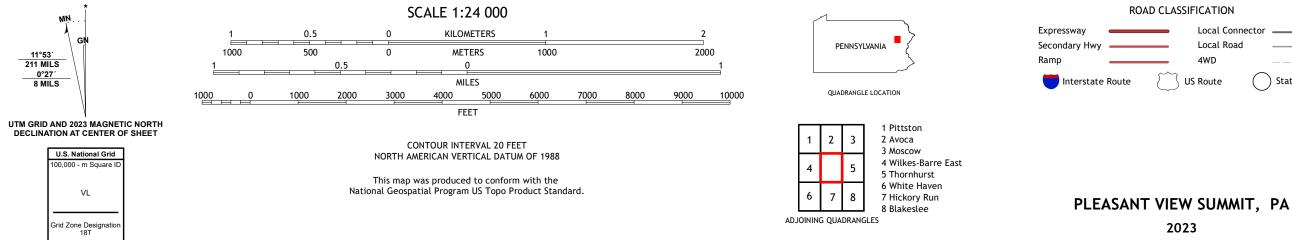
MŅ.

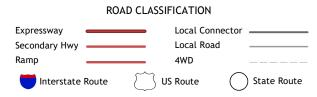
11°53′ 211 MILS

0°27´ 8 MILS

GI

VL





2023

