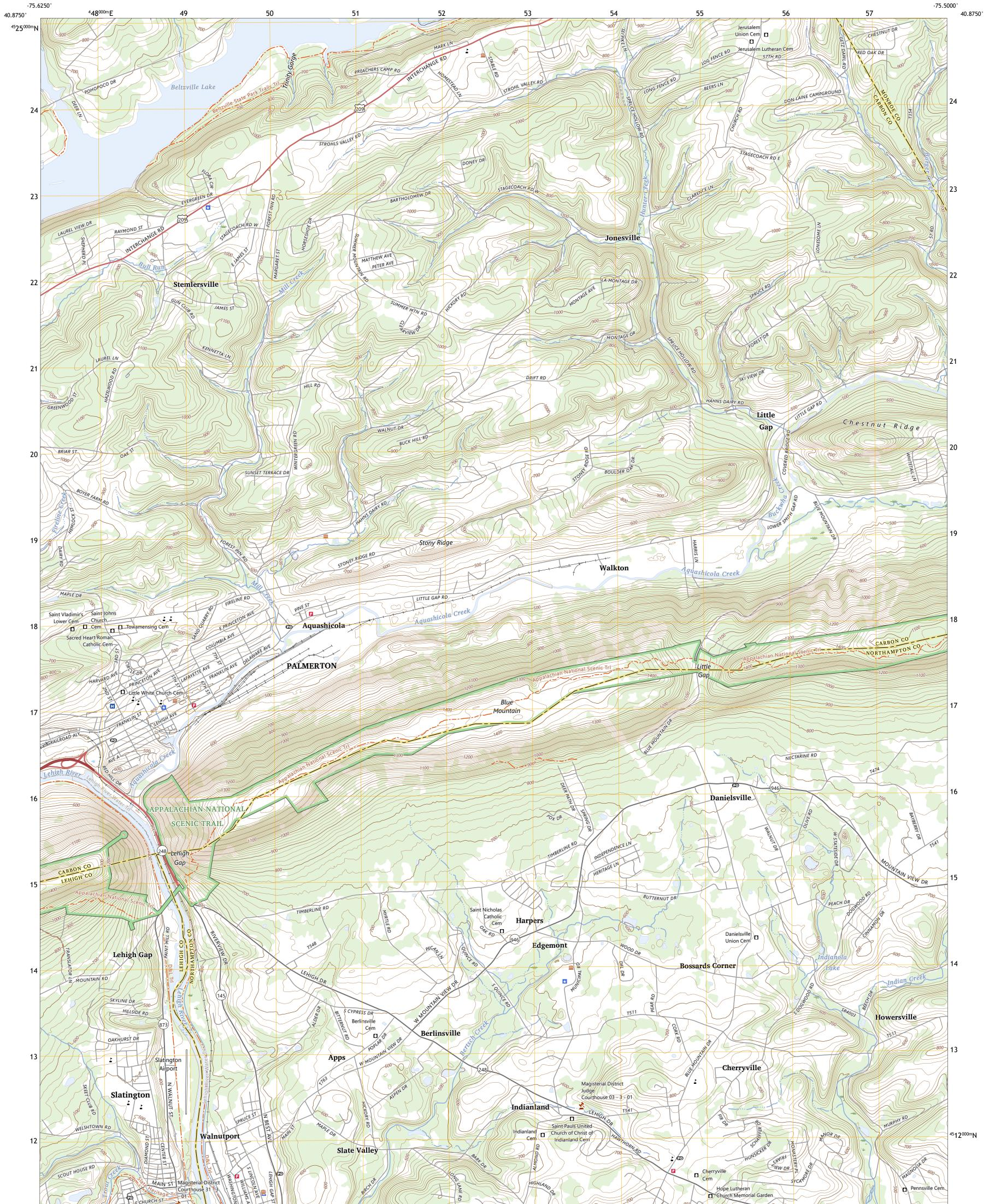


## U.S. DEPARTMENT OF THE INTERIOR U.S. GEOLOGICAL SURVEY



PALMERTON QUADRANGLE PENNSYLVANIA 7.5-MINUTE SERIES





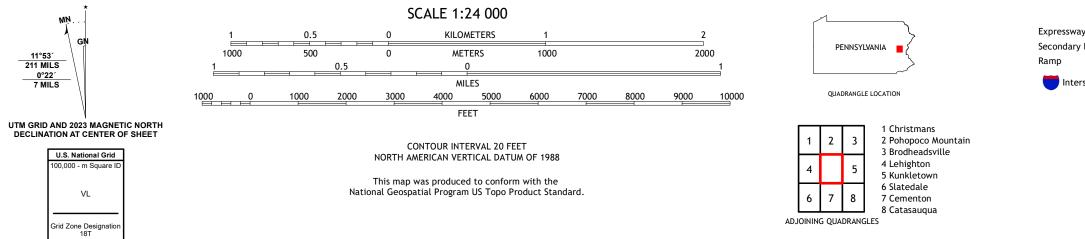
Produced by the United States Geological Survey North American Datum of 1983 (NAD83) World Geodetic System of 1984 (WGS84). Projection and 1 000-meter grid: Universal Transverse Mercator, Zone 18T This map is not a legal document. Boundaries may be generalized for this map scale. Private lands within government reservations may not be shown. Obtain permission before entering private lands.


......NAIP, June 2017 - December 2017 U.S. Census Bureau, 2016 - 2016 .....GNIS, 1979 - 2023 Imagery.... Roads..... Names..... .....National Hydrography Dataset, 2001 - 2022 .....National Elevation Dataset, 2022 .....Multiple sources; see metadata file 2020 - 2022 Hydrography..... Contours.. Boundaries.... Wetlands 1981 Wetlands... ..FWS National Inventory

MŅ.

11°53′ 211 MILS

0°22′ 7 MILS





PALMERTON, PA

2023

