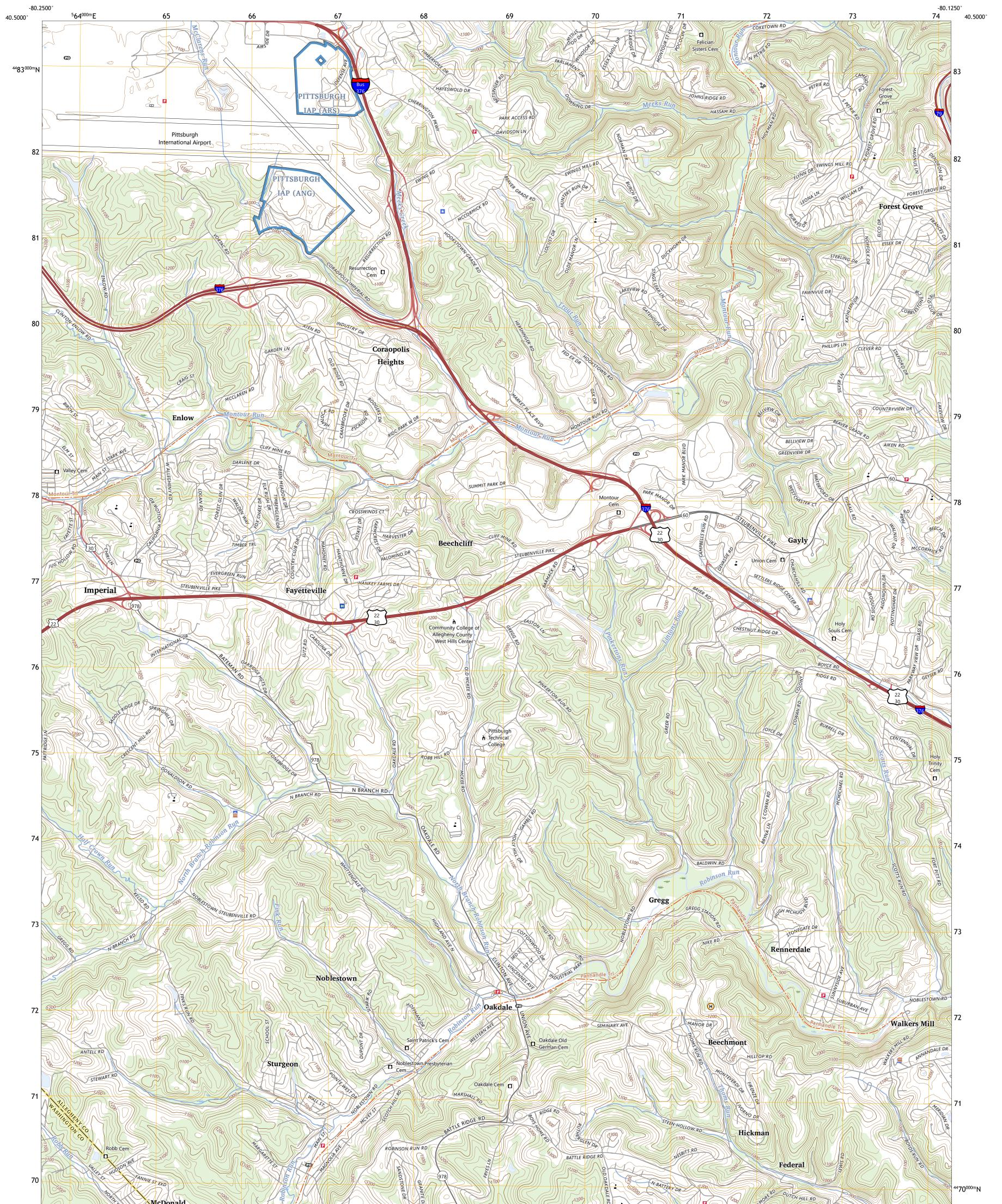
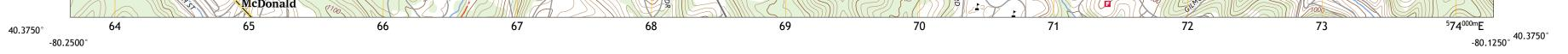


## U.S. DEPARTMENT OF THE INTERIOR U.S. GEOLOGICAL SURVEY



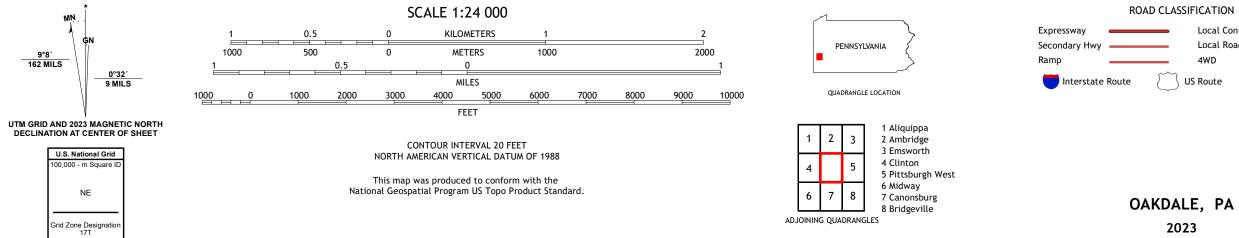
OAKDALE QUADRANGLE PENNSYLVANIA 7.5-MINUTE SERIES





Produced by the United States Geological Survey North American Datum of 1983 (NAD83) World Geodetic System of 1984 (WGS84). Projection and 1 000-meter grid:Universal Transverse Mercator, Zone 17T This map is not a legal document. Boundaries may be generalized for this map scale. Private lands within government reservations may not be shown. Obtain permission before entering private lands.

Imagery.... Roads..... ......NAIP, May 2017 - December 2017 U.S. Census Bureau, 2016 .....GNIS, 1979 - 2023 Names..... .....National Hydrography Dataset, 2002 - 2019 .....National Elevation Dataset, 2021 ....Multiple sources; see metadata file 2020 - 2022 Hydrography..... Contours.. Boundaries.... ..FWS Wetlands 1982 Wetlands... National Inventory



ROAD CLASSIFICATION Local Connector Local Road \_\_\_\_\_ \_\_\_\_ 4WD US Route State Route lnterstate Route

2023

