


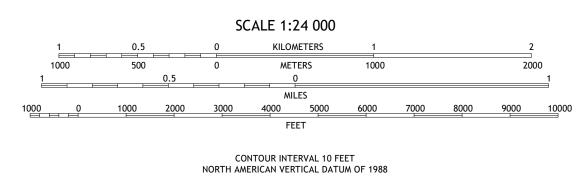
..FWS National Wetlands Inventory 1977 - 2011



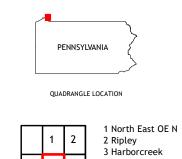
NG

Grid Zone Designati 17T

PG



This map was produced to conform with the National Geospatial Program US Topo Product Standard.



ADJOINING QUADRANGLES

4 South Ripley 5 Hammett

6 Wattsburg

7 Clymer

