
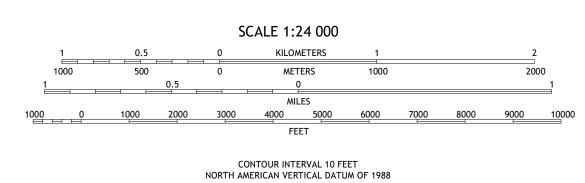


Wetlands....

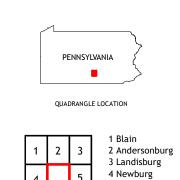
...FWS National Wetlands Inventory 1980 - 1984



Grid Zone Designation



This map was produced to conform with the National Geospatial Program US Topo Product Standard.



ADJOINING QUADRANGLES

5 Plainfield

8 Dickinson

6 Shippensburg 7 Walnut Bottom



