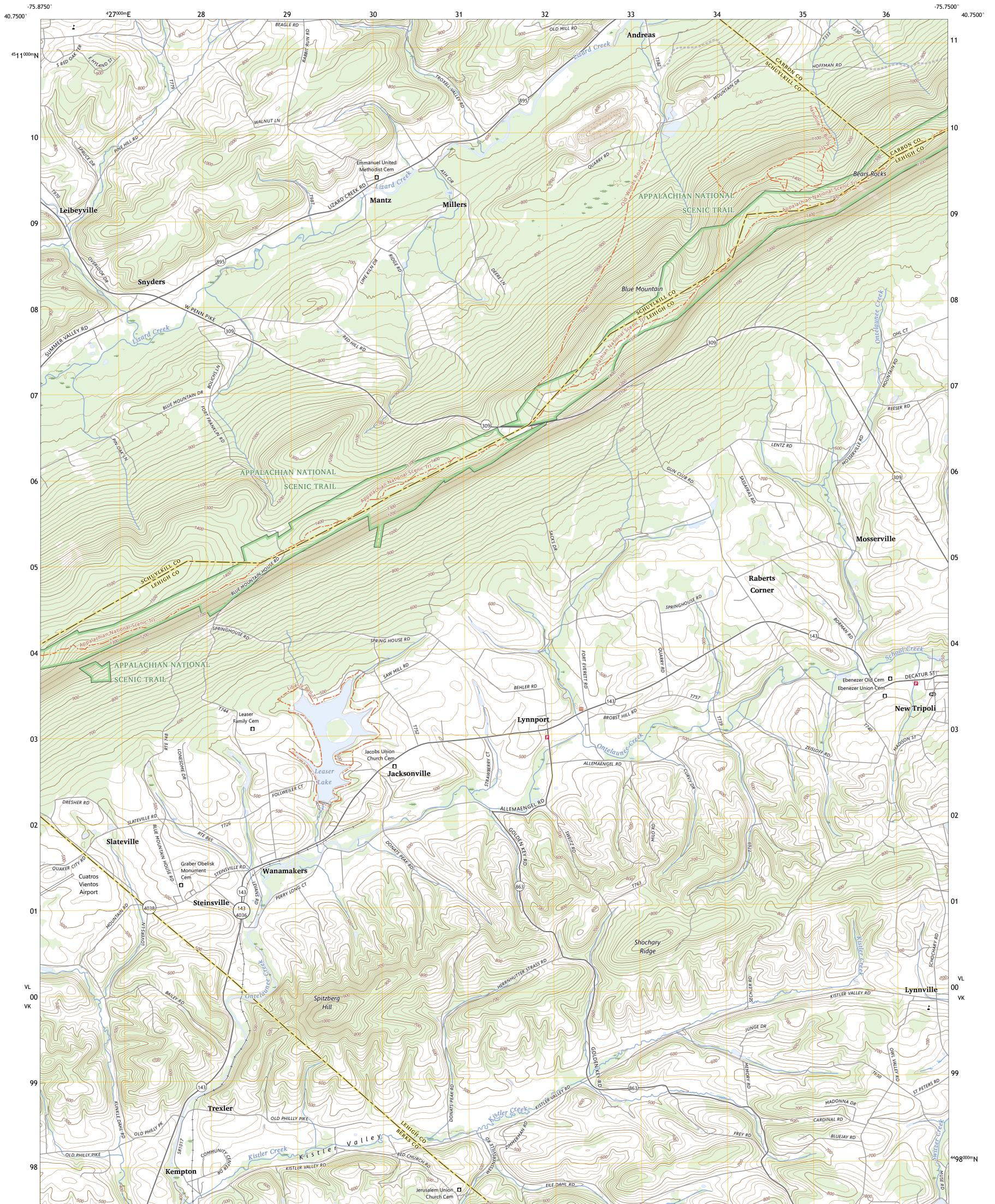



## U.S. DEPARTMENT OF THE INTERIOR U.S. GEOLOGICAL SURVEY



NEW TRIPOLI QUADRANGLE PENNSYLVANIA 7.5-MINUTE SERIES

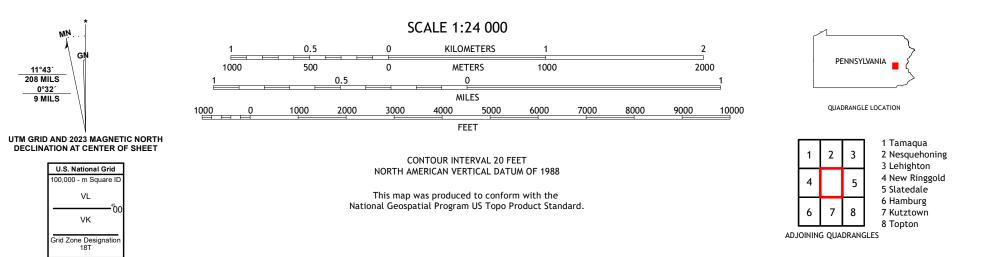




Produced by the United States Geological Survey North American Datum of 1983 (NAD83) World Geodetic System of 1984 (WGS84). Projection and 1 000-meter grid:Universal Transverse Mercator, Zone 18T This map is not a legal document. Boundaries may be generalized for this map scale. Private lands within government reservations may not be shown. Obtain permission before entering private lands.

Imagery.... Roads..... Names..... Hydrography..... Contours.. Boundaries.... ..FWS Wetlands 1981 Wetlands... National Inventory

11°43′ 208 MILS



ROAD CLASSIFICATION Expressway Local Connector Local Road Secondary Hwy 🗕 \_\_\_\_\_ Ramp 4WD US Route State Route lnterstate Route



