


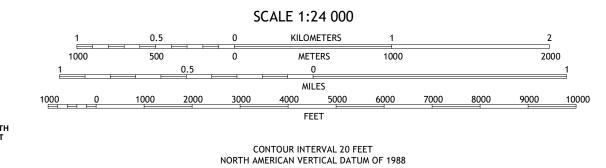
-77.2500°



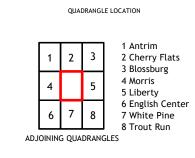
UM

UL

Grid Zone Designation



This map was produced to conform with the National Geospatial Program US Topo Product Standard.



PENNSYLVANIA