


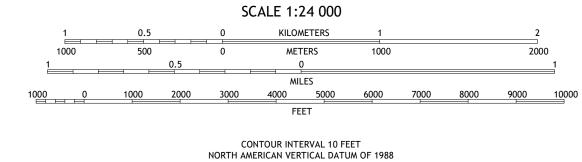
...FWS National Wetlands Inventory 1977 - 2011

Produced by the United States Geological Survey

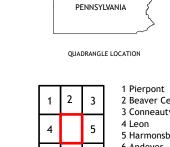


NG

Grid Zone Designation



This map was produced to conform with the National Geospatial Program US Topo Product Standard.



ROAD CLASSIFICATION

US Route

Secondary Hwy -

Interstate Route

Ramp

Local Road

4WD