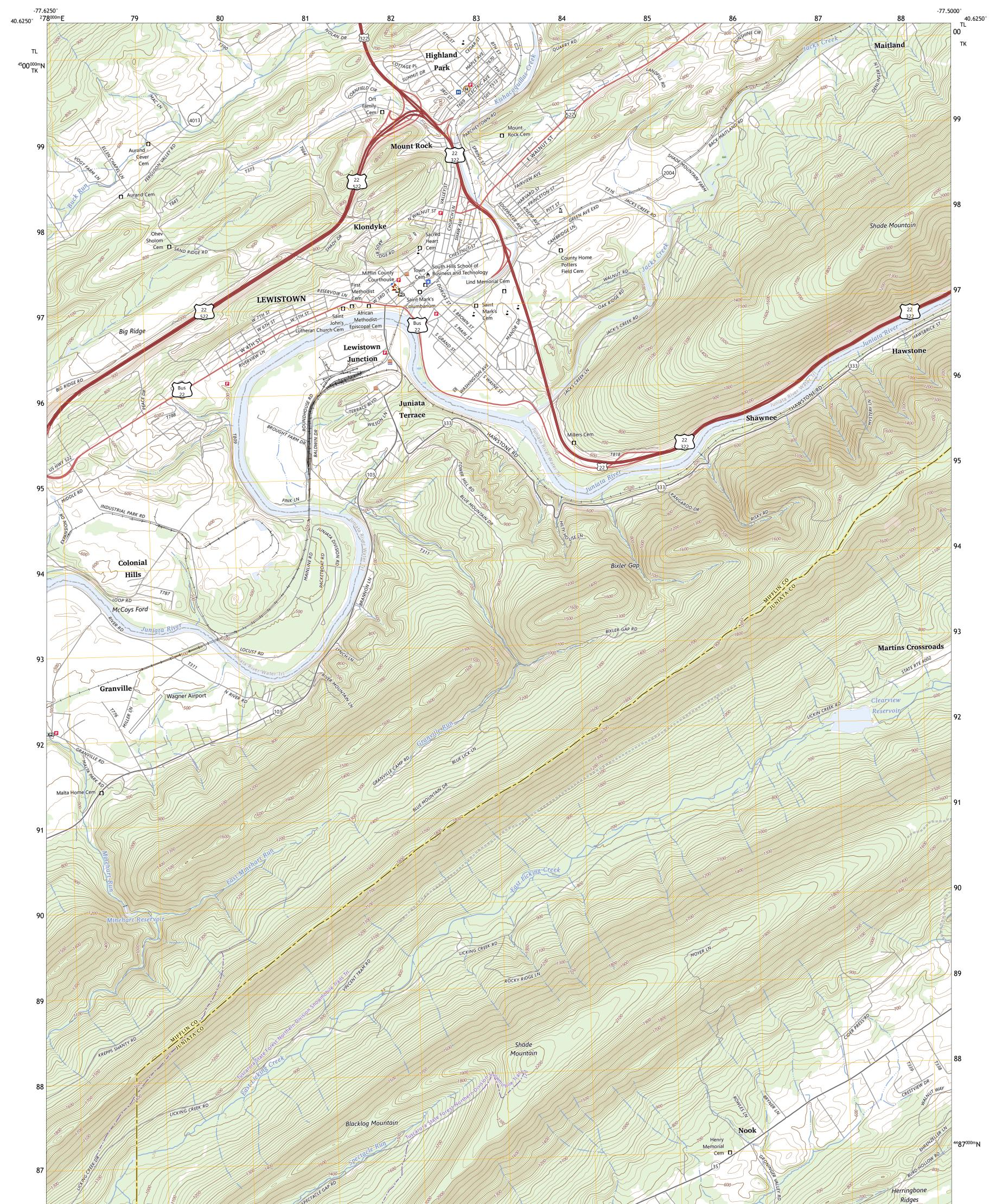



U.S. DEPARTMENT OF THE INTERIOR U.S. GEOLOGICAL SURVEY



LEWISTOWN QUADRANGLE PENNSYLVANIA 7.5-MINUTE SERIES





Produced by the United States Geological Survey North American Datum of 1983 (NAD83) World Geodetic System of 1984 (WGS84). Projection and 1 000-meter grid:Universal Transverse Mercator, Zone 18T This map is not a legal document. Boundaries may be generalized for this map scale. Private lands within government reservations may not be shown. Obtain permission before entering private lands.

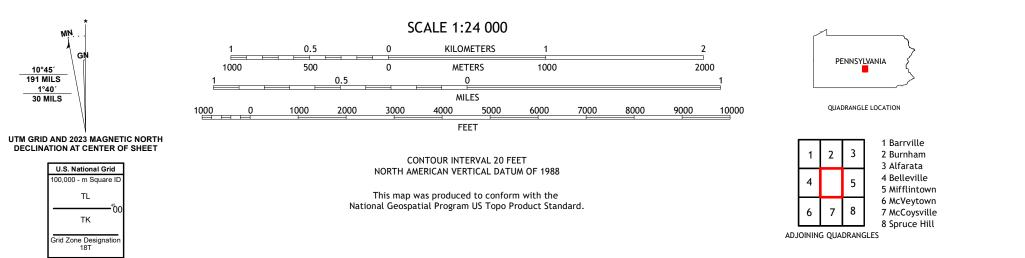
Imagery.... Roads..... Names.....NAIP, June 2017 - December 2017 U.S. Census Bureau, 2016 - 2016GNIS, 1979 - 2023National Hydrography Dataset, 2002 - 2023National Elevation Dataset, 2019Multiple sources; see metadata file 2021 - 2022 Hydrography..... Contours.. Boundaries.... ..FWS Wetlands 1977 Wetlands... National Inventory

MN

10°45′ 191 MILS

1°40′ 30 MILS

GN





LEWISTOWN, PA

2023

