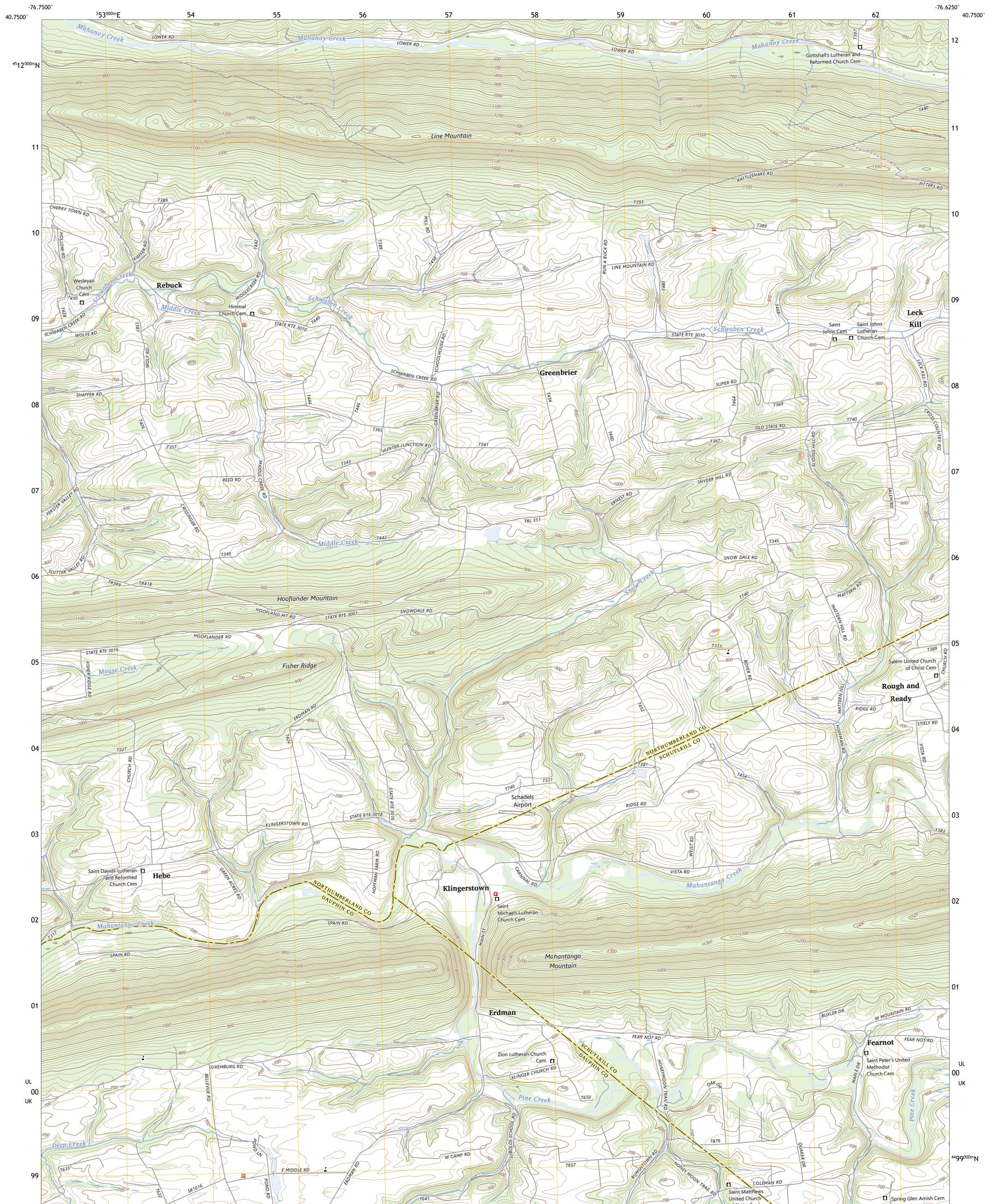


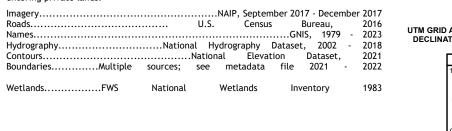


KLINGERSTOWN QUADRANGLE PENNSYLVANIA 7.5-MINUTE SERIES





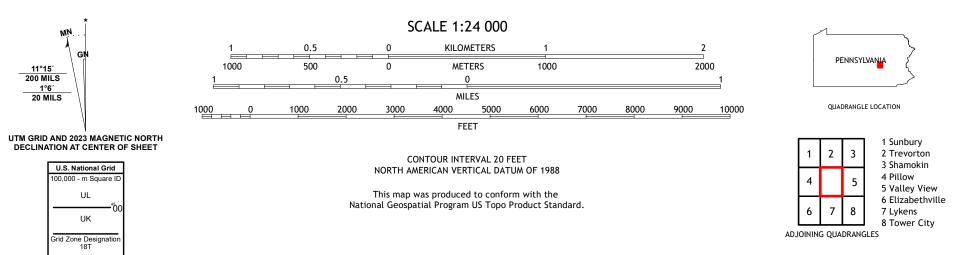
Produced by the United States Geological Survey North American Datum of 1983 (NAD83) World Geodetic System of 1984 (WGS84). Projection and 1 000-meter grid:Universal Transverse Mercator, Zone 18T This map is not a legal document. Boundaries may be generalized for this map scale. Private lands within government reservations may not be shown. Obtain permission before entering private lands.



MŅ

11°15′ 200 MILS

1°6′ 20 MILS



ROAD CLASSIFICATION Expressway Local Connector Local Road Secondary Hwy 🗕 _____ Ramp 4WD US Route State Route lnterstate Route

