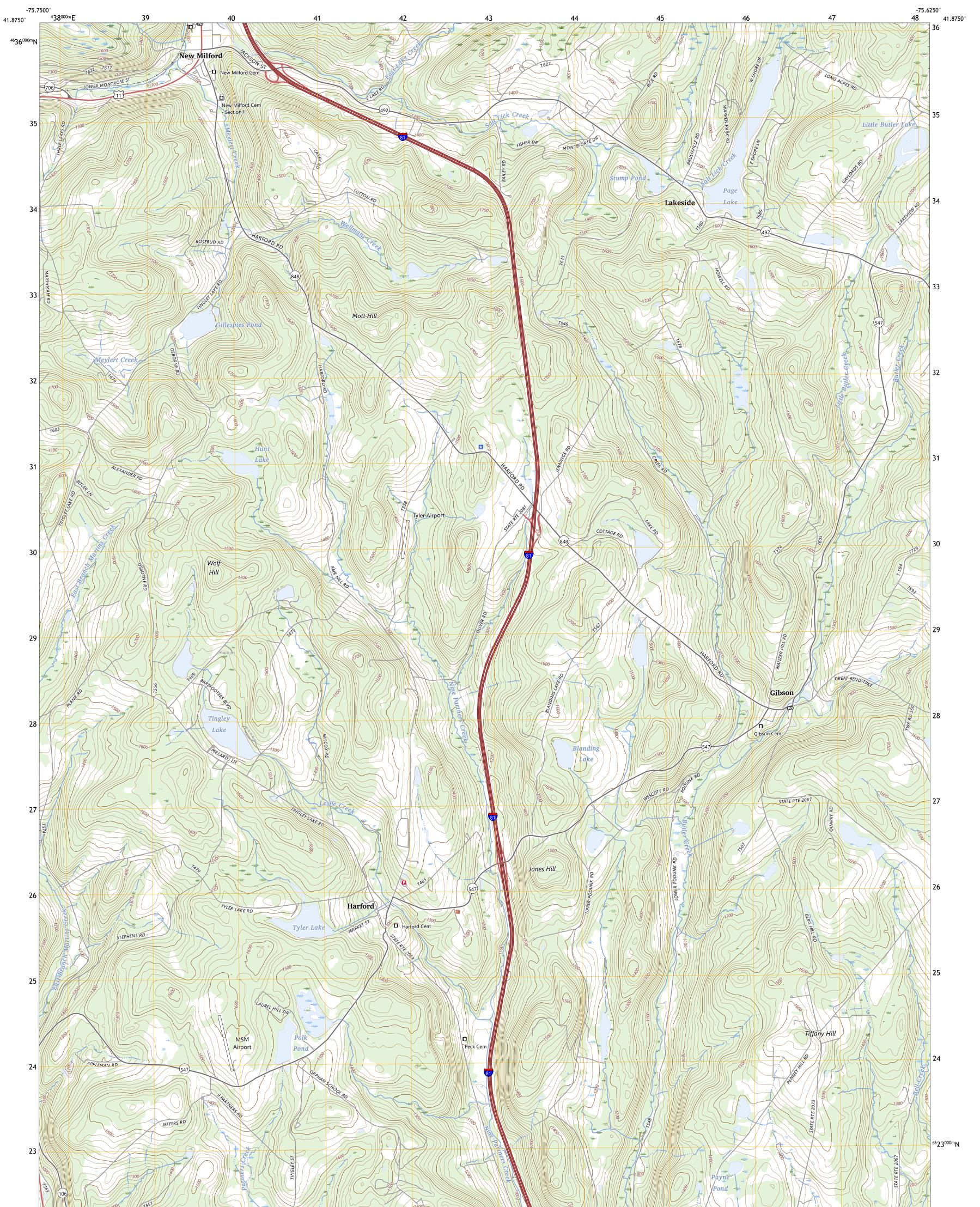





HARFORD QUADRANGLE PENNSYLVANIA - SUSQUEHANNA COUNTY 7.5-MINUTE SERIES





Produced by the United States Geological Survey North American Datum of 1983 (NAD83) World Geodetic System of 1984 (WGS84). Projection and 1 000-meter grid:Universal Transverse Mercator, Zone 18T This map is not a legal document. Boundaries may be generalized for this map scale. Private lands within government reservations may not be shown. Obtain permission before entering private lands.

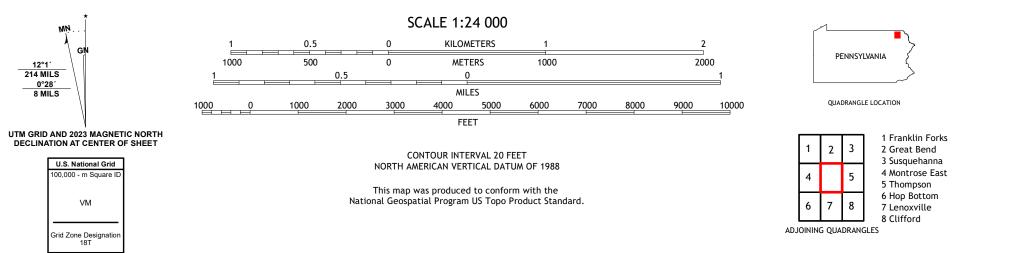
.....NAIP, June 2017 - December 2017 ......U.S. Census Bureau, 2016 ......GNIS, 1979 - 2023 ......Rational Hydrography Dataset, 2002 - 2019 .....National Elevation Dataset, 2022 ......Multiple sources; see metadata file 2021 - 2022 Imagery..... Roads...... Names..... Hydrography..... Contours.... Boundaries.... ...FWS National Wetlands Inventory 1976 - 1988 Wetlands....

MŅ.

VM

12°1′ 214 MILS

0°28′ 8 MILS



ROAD CLASSIFICATION Local Connector Expressway Local Road Secondary Hwy 🗕 \_\_\_\_\_ \_\_\_\_ Ramp 4WD \_\_\_\_\_ US Route State Route Interstate Route

