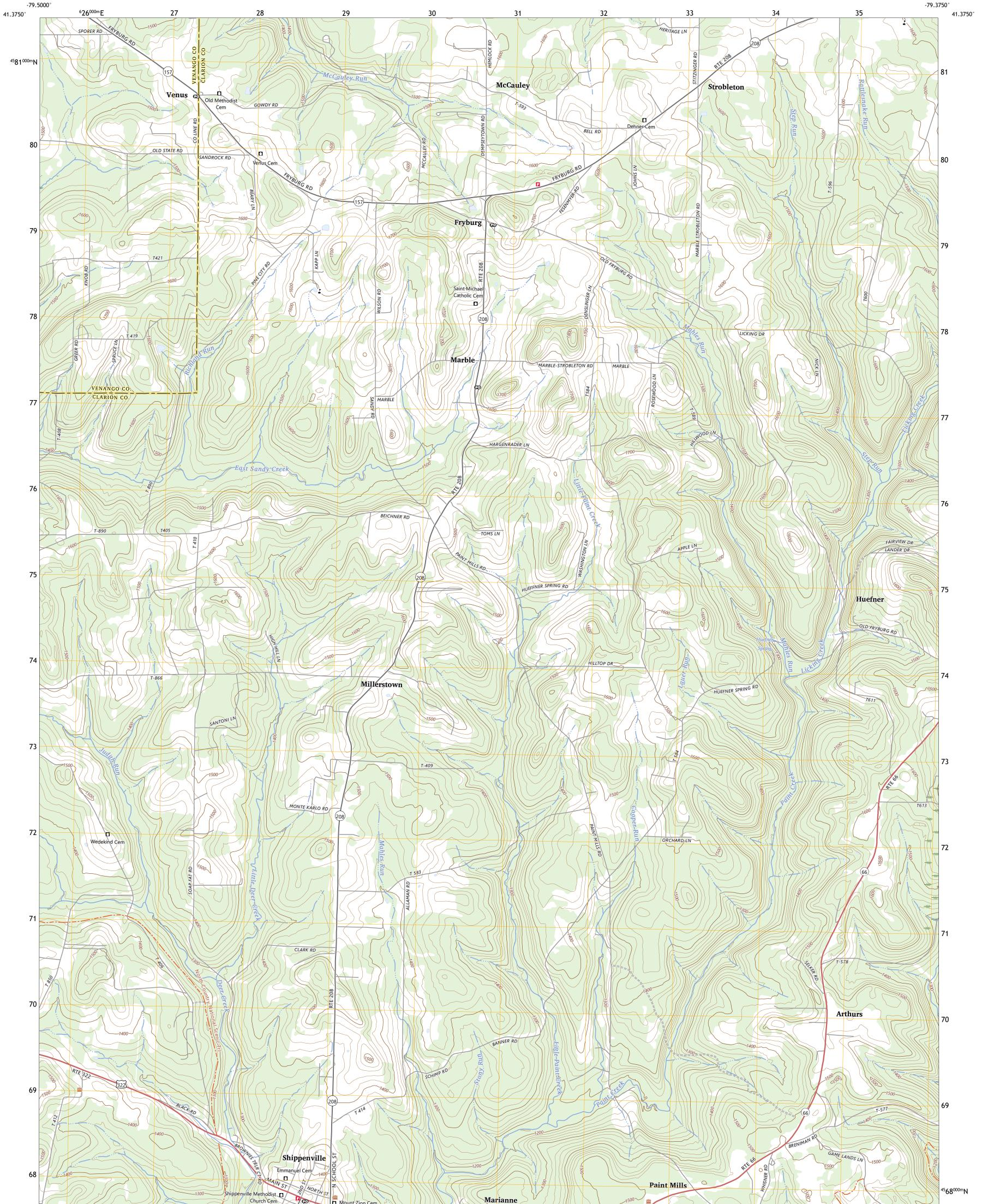



U.S. DEPARTMENT OF THE INTERIOR U.S. GEOLOGICAL SURVEY



FRYBURG QUADRANGLE PENNSYLVANIA 7.5-MINUTE SERIES

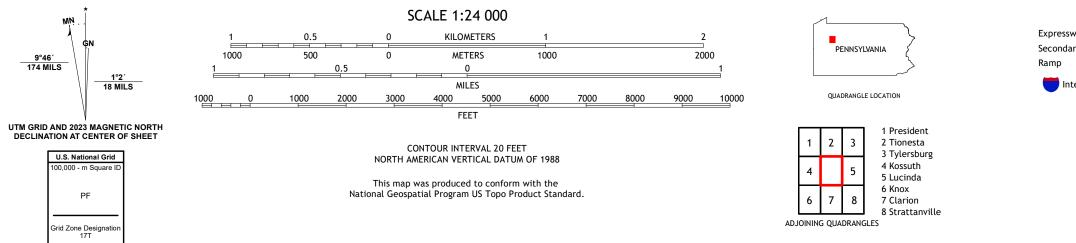




Produced by the United States Geological Survey North American Datum of 1983 (NAD83) World Geodetic System of 1984 (WGS84). Projection and 1 000-meter grid:Universal Transverse Mercator, Zone 17T This map is not a legal document. Boundaries may be generalized for this map scale. Private lands within government reservations may not be shown. Obtain permission before entering private lands.

Imagery.... Roads..... Names..... Hydrography..... Contours..... Boundaries.... Inventory Wetlands... ..FWS National Wetlands 1977

9°46′ 174 MILS



ROAD CLASSIFICATION Local Connector Expressway Local Road Secondary Hwy 🗕 _____ 4WD _____ US Route State Route 🛑 Interstate Route

FRYBURG, PA

2023

