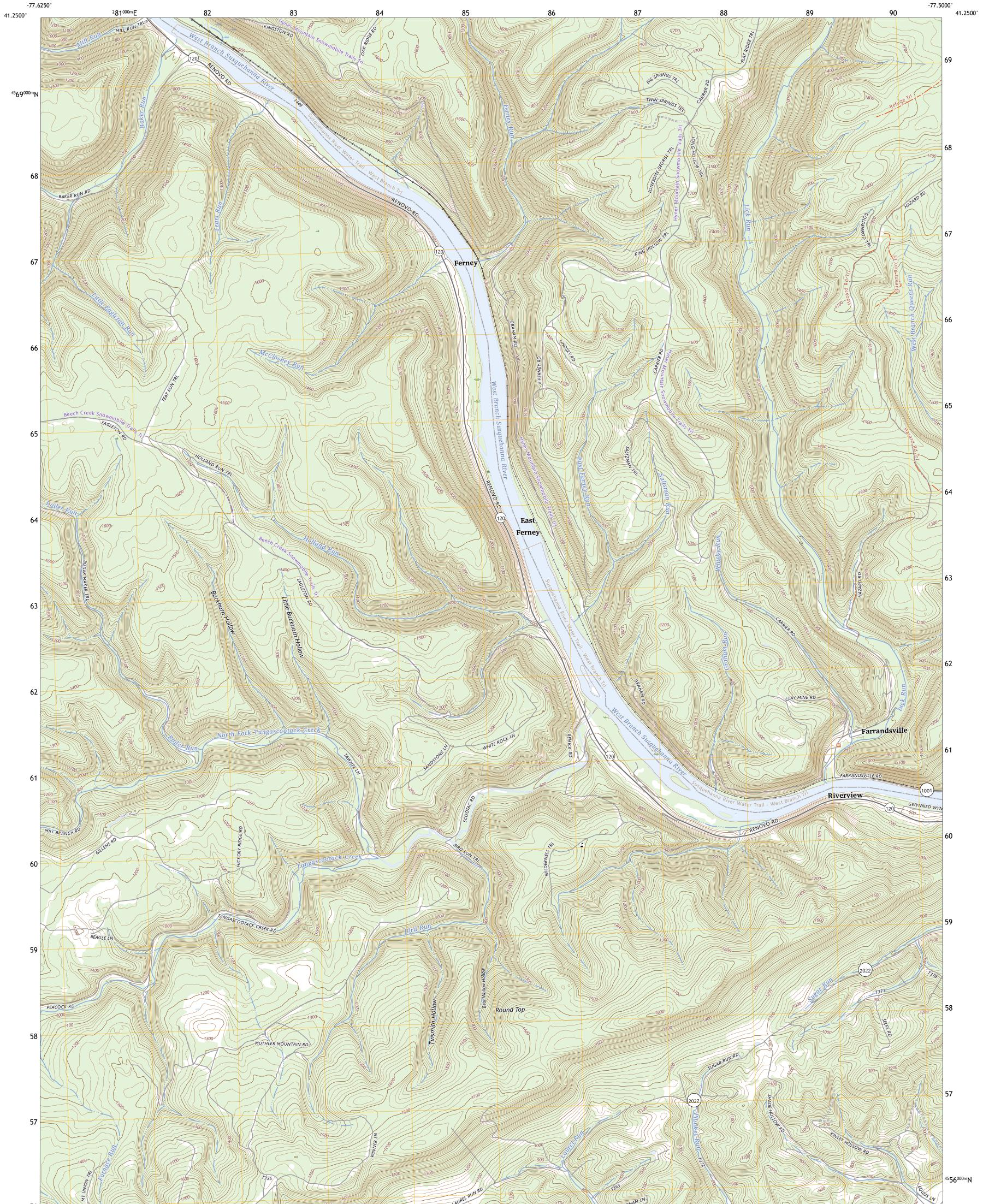
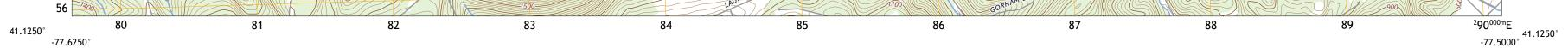


U.S. DEPARTMENT OF THE INTERIOR U.S. GEOLOGICAL SURVEY



FARRANDSVILLE QUADRANGLE PENNSYLVANIA - CLINTON COUNTY 7.5-MINUTE SERIES





Produced by the United States Geological Survey North American Datum of 1983 (NAD83) World Geodetic System of 1984 (WGS84). Projection and 1 000-meter grid:Universal Transverse Mercator, Zone 18T This map is not a legal document. Boundaries may be generalized for this map scale. Private lands within government reservations may not be shown. Obtain permission before entering private lands.

lmagery..... Roads..... Names..... Hydrography.... Contours..... Boundaries.....Multij Wetlands.... ..FWS National Wetlands Inventory 1983

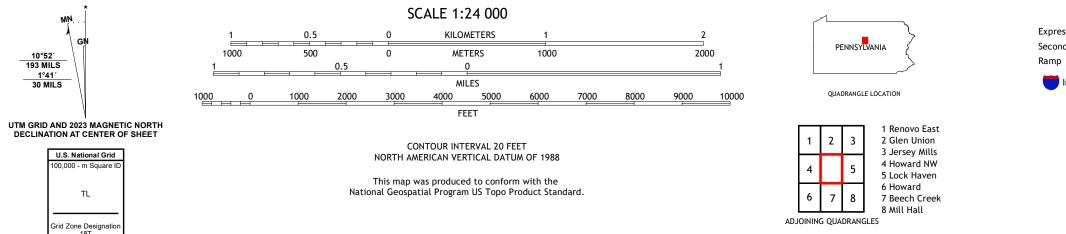
MN .

10°52′ 193 MILS <u>1°41′</u> 30 MILS

GN

TL

Grid Zone Designation 18T



ROAD CLASSIFICATION Local Connector Expressway Local Road Secondary Hwy 🗕 _____ ____ Ramp 4WD _____ US Route State Route 🛑 Interstate Route

FARRANDSVILLE, PA

2023

