


..FWS National Wetlands Inventory 1981 - 1982

Produced by the United States Geological Survey

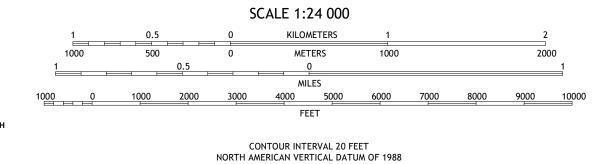
World Geodetic System of 1984 (WGS84). Projection and

North American Datum of 1983 (NAD83)

Wetlands...

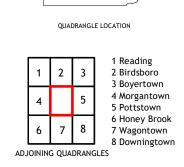


Grid Zone Designati 18T



This map was produced to conform with the

National Geospatial Program US Topo Product Standard.



PENNSYLVANIA

Secondary Hwy —

Ramp