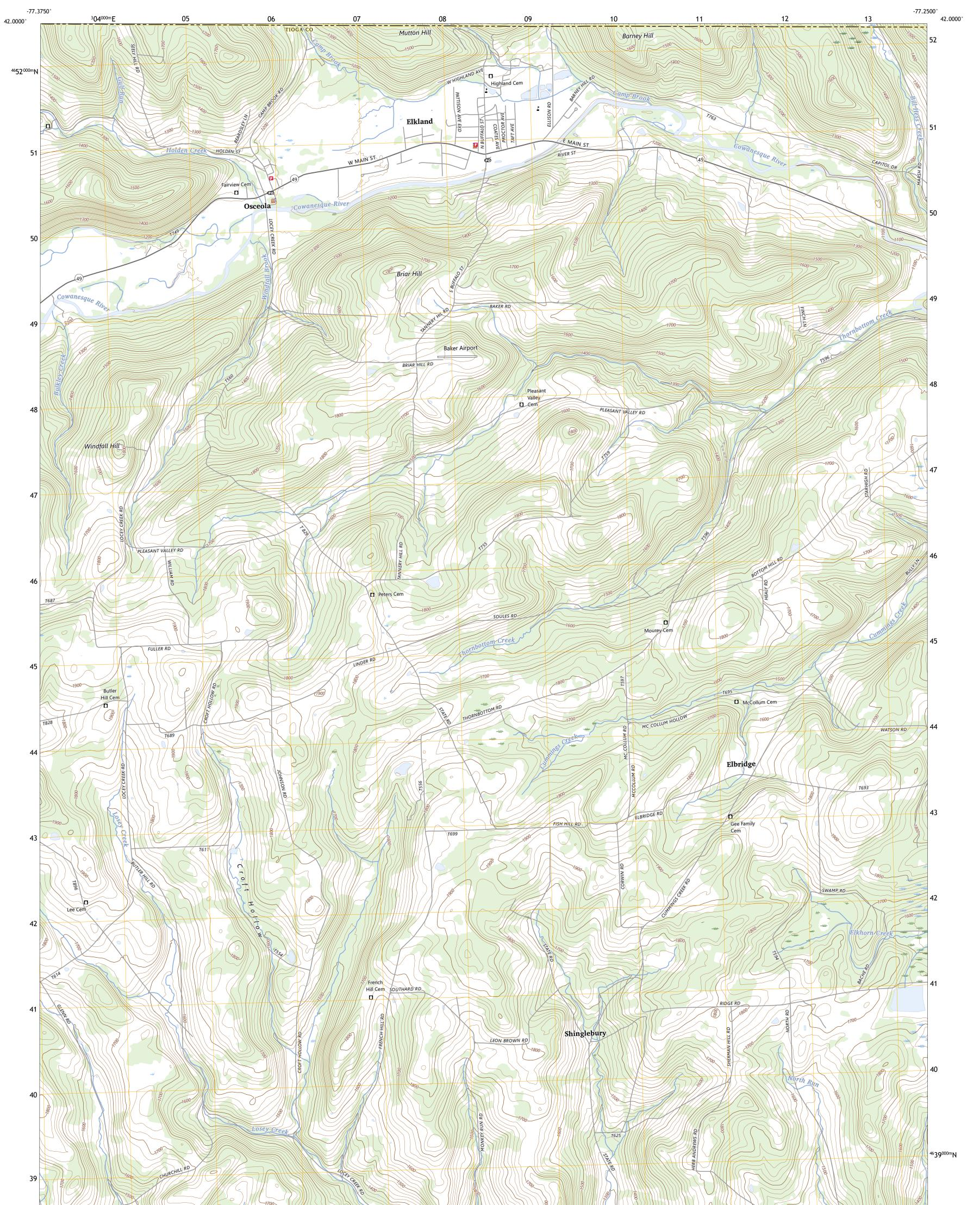
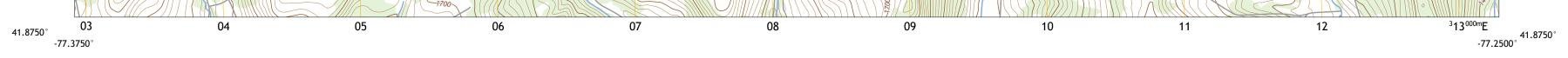




ELKLAND QUADRANGLE PENNSYLVANIA - NEW YORK 7.5-MINUTE SERIES





Produced by the United States Geological Survey North American Datum of 1983 (NAD83) World Geodetic System of 1984 (WGS84). Projection and 1 000-meter grid:Universal Transverse Mercator, Zone 18T This map is not a legal document. Boundaries may be generalized for this map scale. Private lands within government reservations may not be shown. Obtain permission before entering private lands.

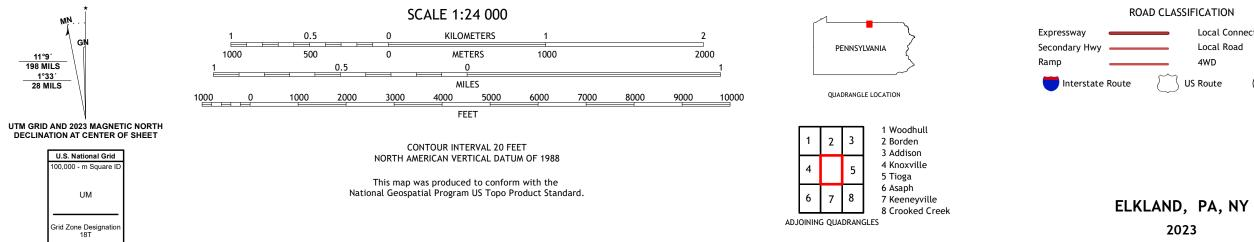
Imagery.... Roads..... Names..... Hydrography..... Contours.. Boundaries.... Wetlands.... ..FWS National Wetlands Inventory 1983

MN .

11°9′ 198 MILS

1°33´ 28 MILS

GI





2023

