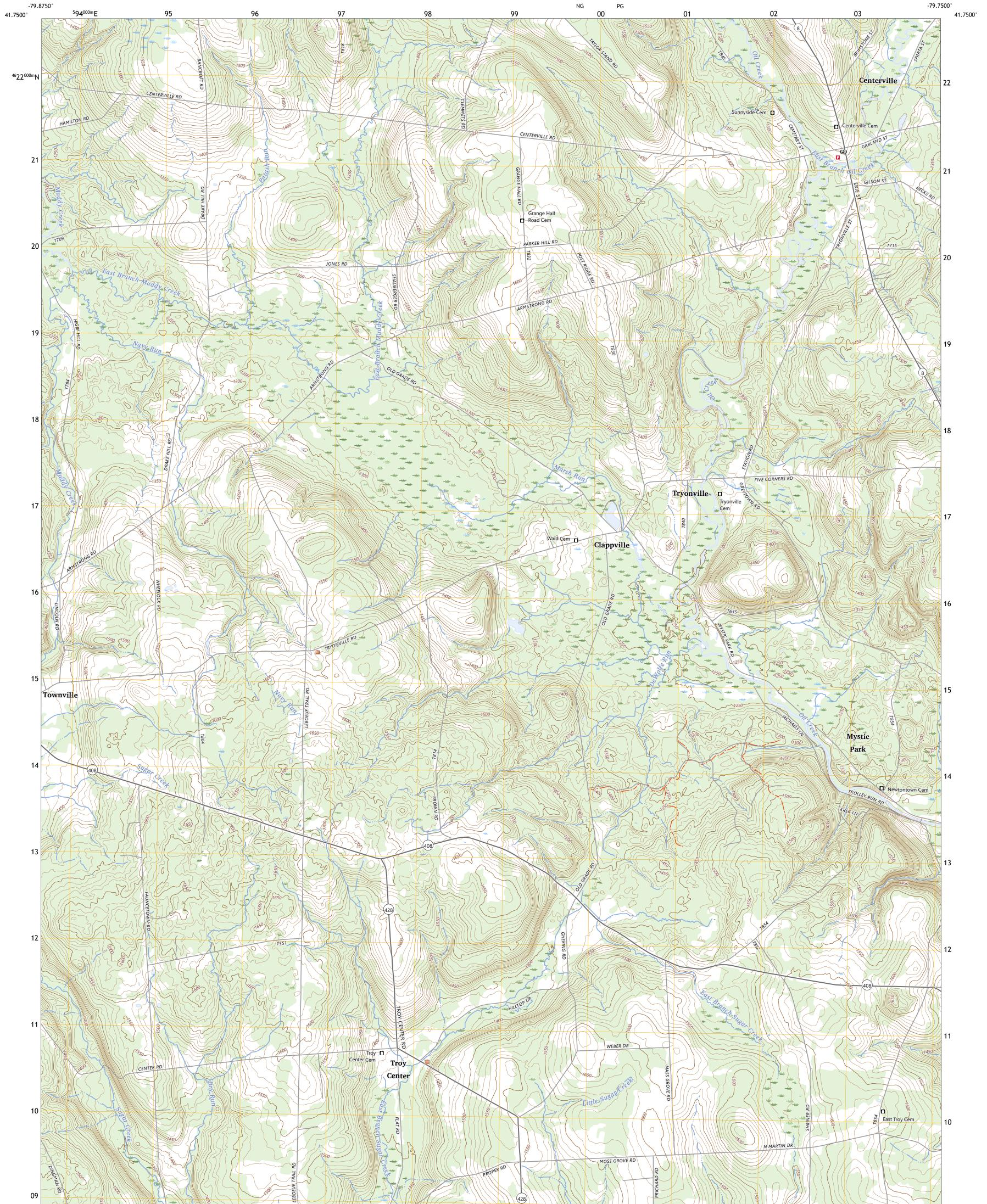


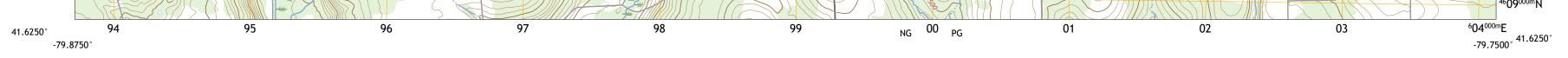
U.S. DEPARTMENT OF THE INTERIOR U.S. GEOLOGICAL SURVEY



CENTERVILLE QUADRANGLE PENNSYLVANIA - CRAWFORD COUNTY 7.5-MINUTE SERIES



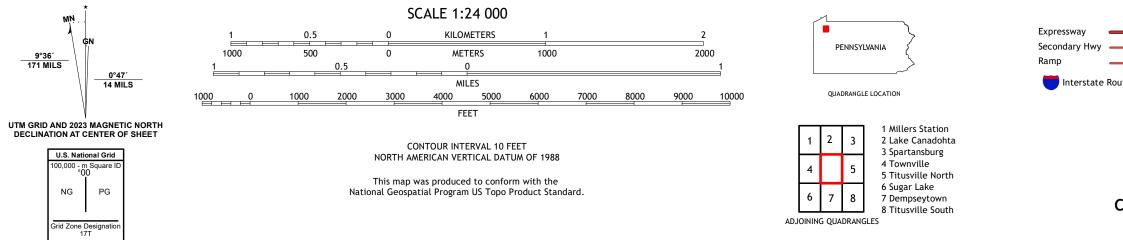
⁴⁶**09**⁰⁰⁰



Produced by the United States Geological Survey North American Datum of 1983 (NAD83) World Geodetic System of 1984 (WGS84). Projection and 1 000-meter grid:Universal Transverse Mercator, Zone 17T This map is not a legal document. Boundaries may be generalized for this map scale. Private lands within government reservations may not be shown. Obtain permission before entering private lands.

.....NAIP, May 2017 - December 2017 U.S. Census Bureau, 2016GNIS, 1979 - 2023National Hydrography Dataset, 2002 - 2022National Elevation Dataset, 2021Multiple sources; see metadata file 2021 - 2022 Imagery..... Roads..... Names..... Hydrography..... Contours.... Boundaries.... ...FWS National Wetlands Inventory 1977 - 2008 Wetlands....

9°36′ 171 MILS



ROAD CLASSIFICATION Local Connector Local Road _____ ____ 4WD ____ US Route State Route Interstate Route

CENTERVILLE, PA

2023

