


Produced by the United States Geological Survey

World Geodetic System of 1984 (WGS84). Projection and

1 000-meter grid:Universal Transverse Mercator, Zone 18T

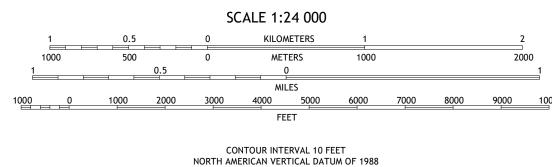
North American Datum of 1983 (NAD83)



VL

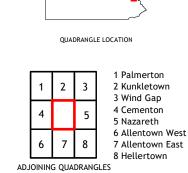
VK

Grid Zone Designati 18T



This map was produced to conform with the

National Geospatial Program US Topo Product Standard.



PENNSYLVANIA

4WD

US Route

Secondary Hwy

Interstate Route

Ramp