


Produced by the United States Geological Survey

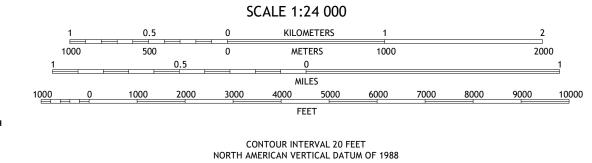
Imagery..... Roads..... Names.....

Boundaries....

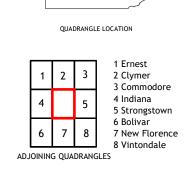
Wetlands....



Grid Zone Designation



This map was produced to conform with the National Geospatial Program US Topo Product Standard.



PENNSYLVANIA