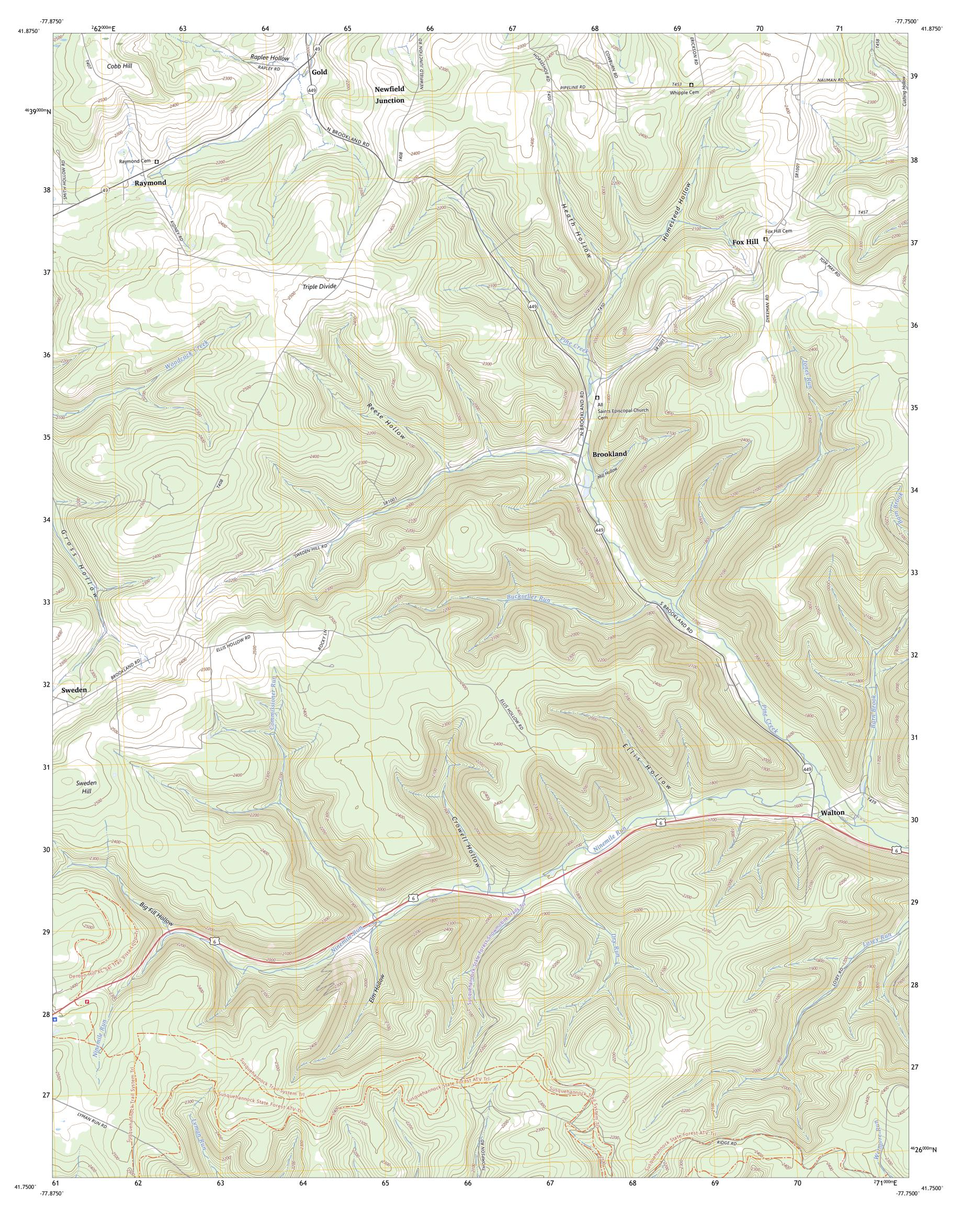

7.5-MINUTE SERIES






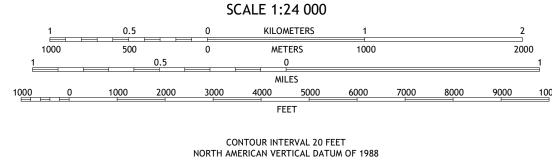
Wetlands

Produced by the United States Geological Survey

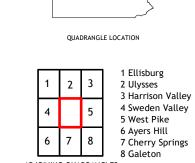
Wetlands....



Grid Zone Designation



This map was produced to conform with the National Geospatial Program US Topo Product Standard.



PENNSYLVANIA

ROAD CLASSIFICATION

US Route

Secondary Hwy -

Interstate Route

Ramp

Local Connector ____

Local Road

4WD