
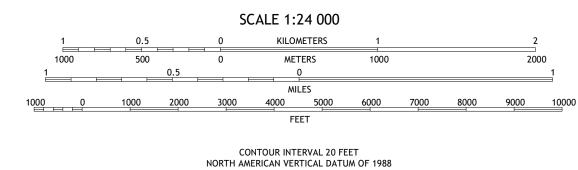


Produced by the United States Geological Survey

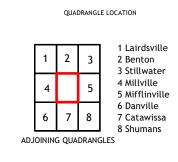


UL

Grid Zone Designation 18T



This map was produced to conform with the National Geospatial Program US Topo Product Standard.



PENNSYLVANIA