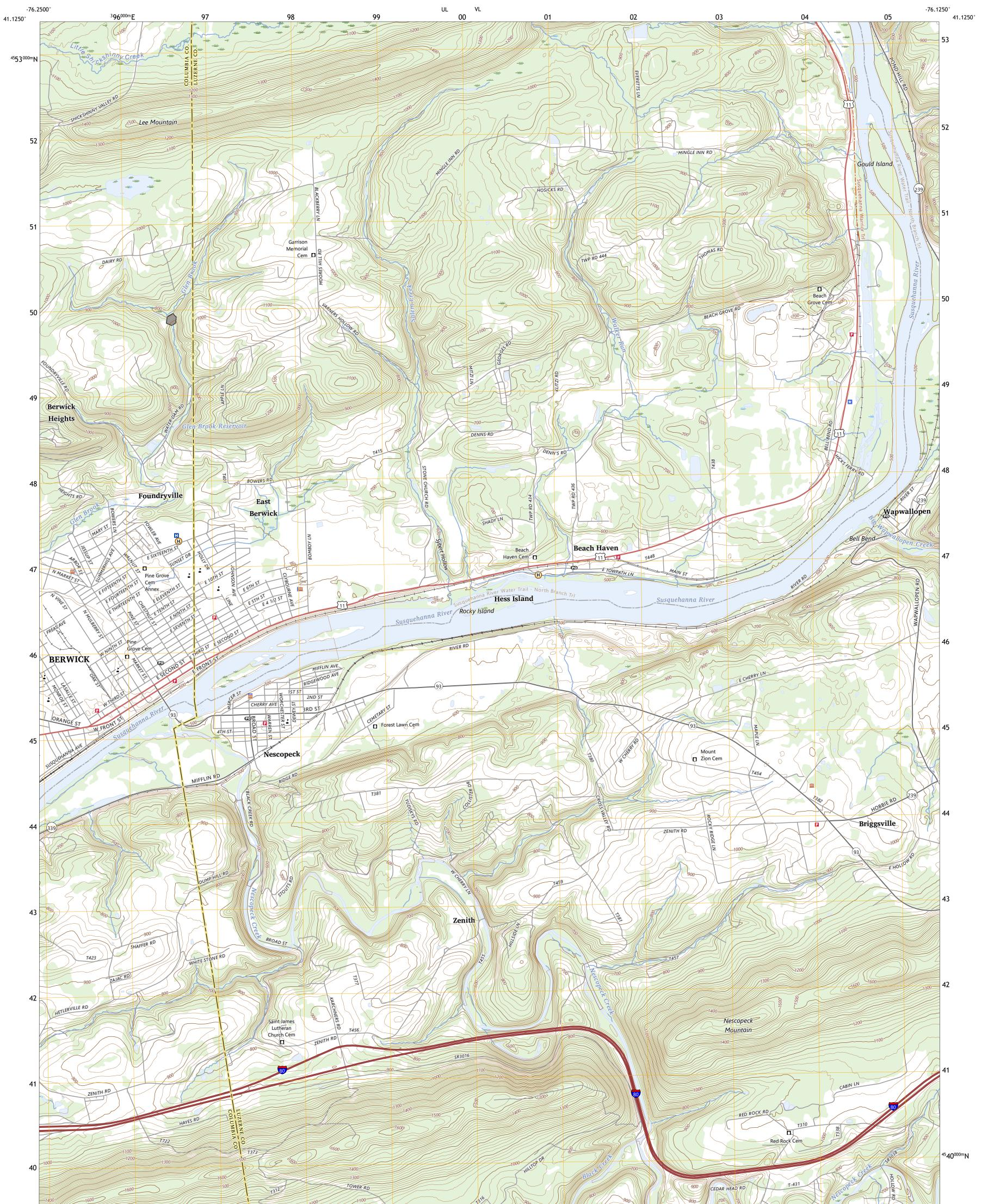



U.S. DEPARTMENT OF THE INTERIOR U.S. GEOLOGICAL SURVEY



BERWICK QUADRANGLE PENNSYLVANIA 7.5-MINUTE SERIES





Produced by the United States Geological Survey North American Datum of 1983 (NAD83) World Geodetic System of 1984 (WGS84). Projection and 1 000-meter grid:Universal Transverse Mercator, Zone 18T This map is not a legal document. Boundaries may be generalized for this map scale. Private lands within government reservations may not be shown. Obtain permission before entering private lands.

Imagery.... Roads..... Names..... Hydrography..... Contours.. Boundaries... ..FWS Wetlands 1976 Wetlands... National Inventory

MŅ.

U.S. National Grid

0,000 - m Squar

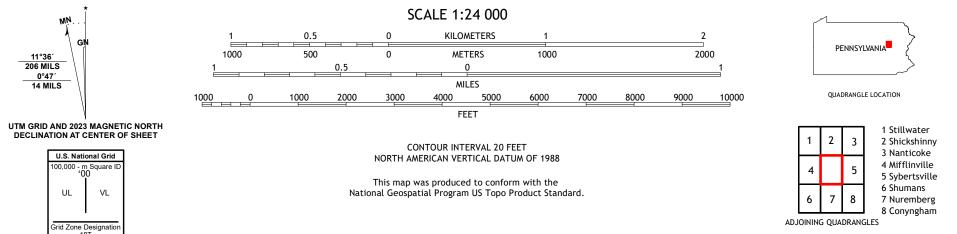
Grid Zone Designati 18T

VL

UL

11°36′ 206 MILS

0°47′ 14 MILS





BERWICK, PA

2023



