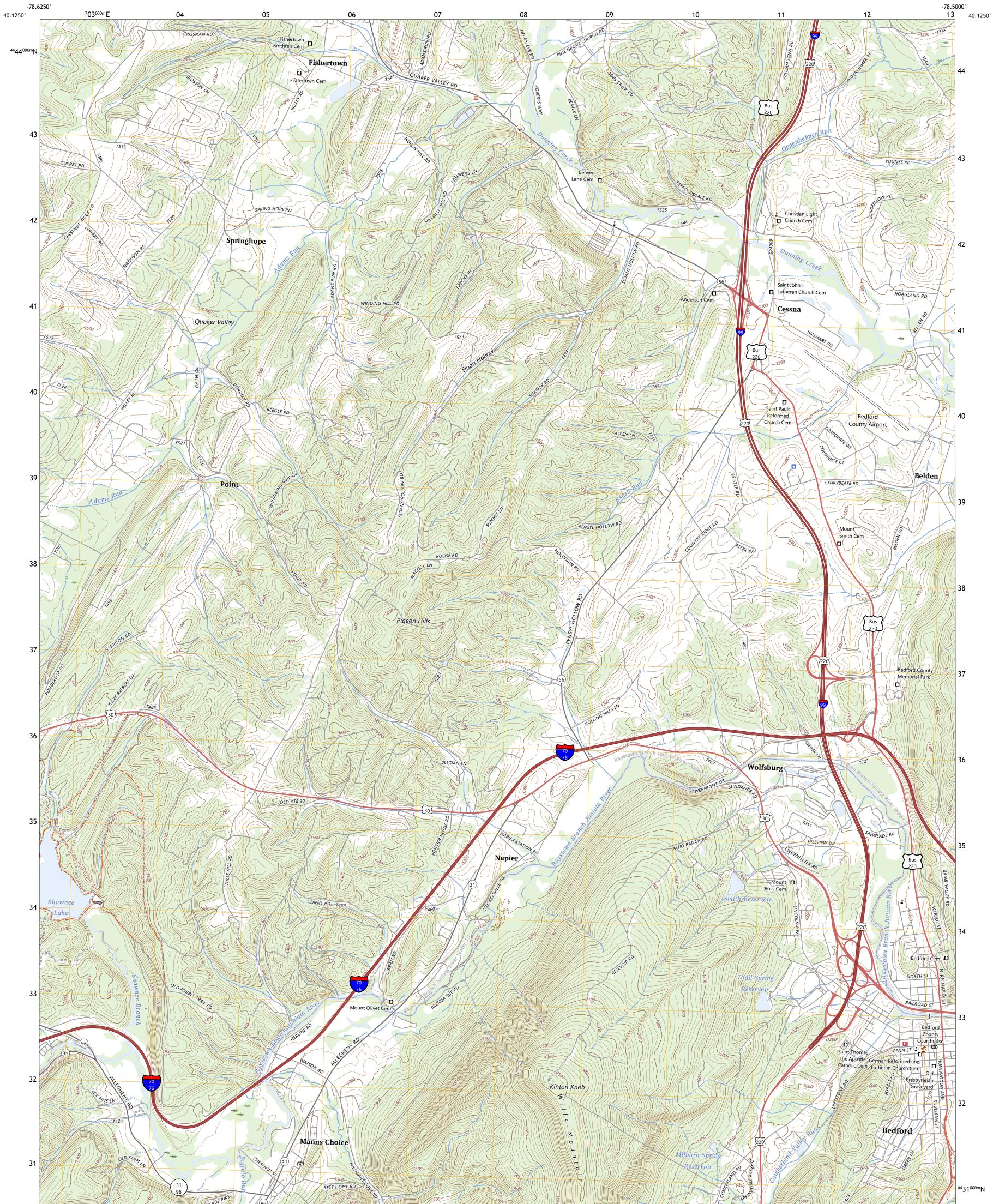
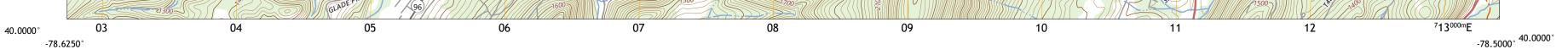


U.S. DEPARTMENT OF THE INTERIOR U.S. GEOLOGICAL SURVEY



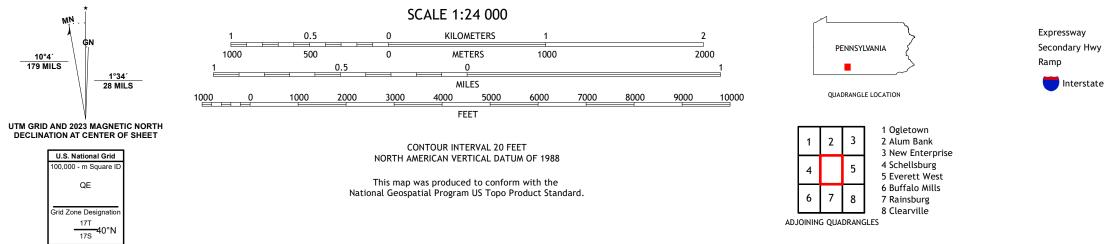






Produced by the United States Geological Survey North American Datum of 1983 (NAD83) World Geodetic System of 1984 (WGS84). Projection and 1 000-meter grid:Universal Transverse Mercator, Zone 17T\17S This map is not a legal document. Boundaries may be generalized for this map scale. Private lands within government reservations may not be shown. Obtain permission before entering private lands.

Imagery......NAIP, September 2017 - December 2017Roads......NAIP, September 2017 - December 2017Roads......Okits, 1979 - 2023Hydrography.....NationalHydrography.....NationalElevationDataset, 2022Boundaries.....MultipleSources; seemetadataFWSNationalWetlandsInventory1977 -1982





BEDFORD, PA

2023

