
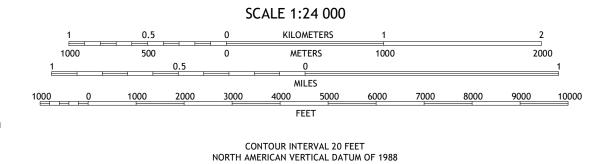


Produced by the United States Geological Survey

North American Datum of 1983 (NAD83) World Geodetic System of 1984 (WGS84). Projection and 1 000-meter grid:Universal Transverse Mercator, Zone 18T

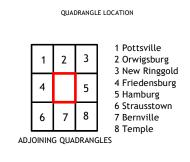


Grid Zone Designation 18T



This map was produced to conform with the

National Geospatial Program US Topo Product Standard.



PENNSYLVANIA