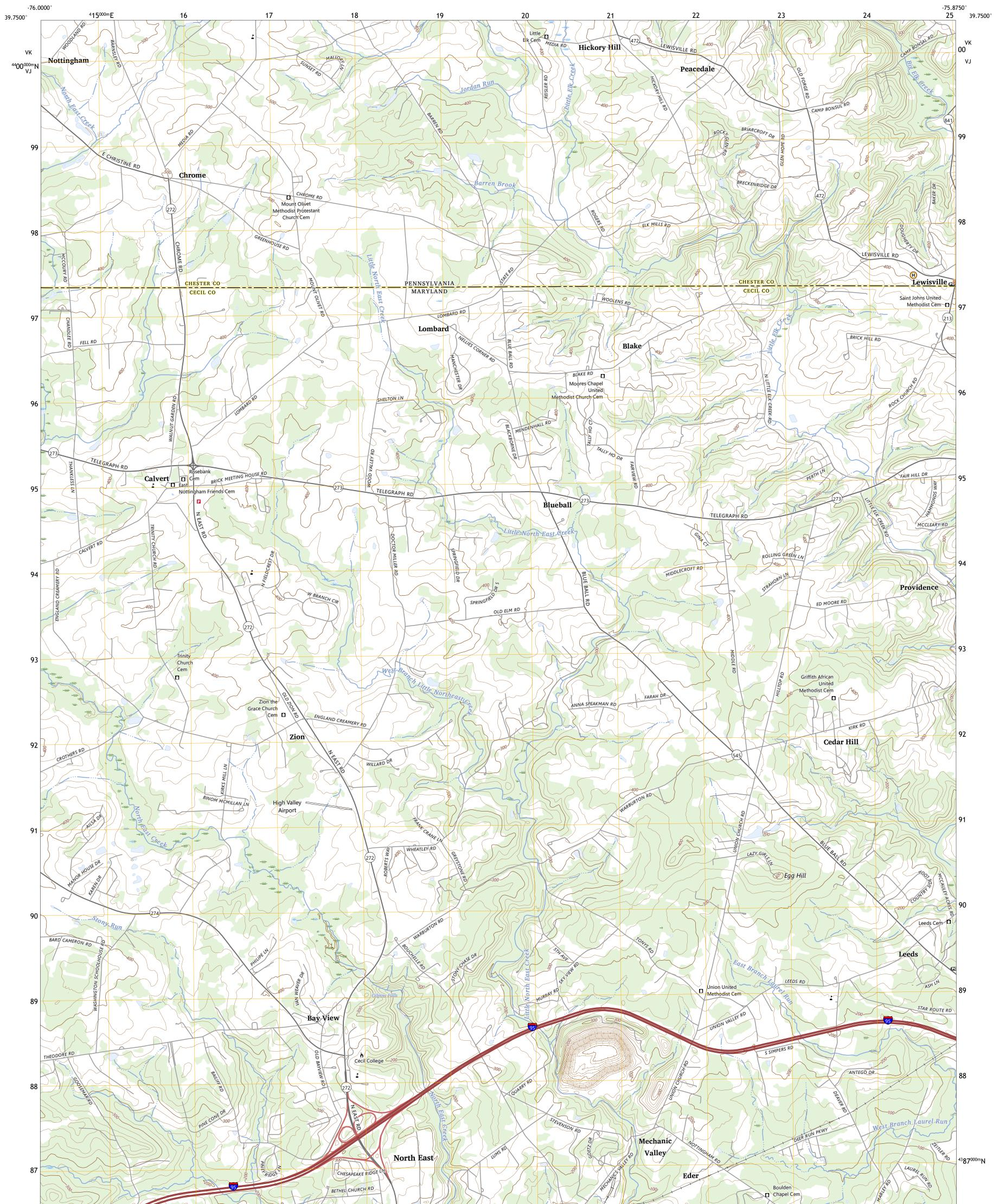


## U.S. DEPARTMENT OF THE INTERIOR U.S. GEOLOGICAL SURVEY




**BAY VIEW QUADRANGLE** MARYLAND - PENNSYLVANIA 7.5-MINUTE SERIES





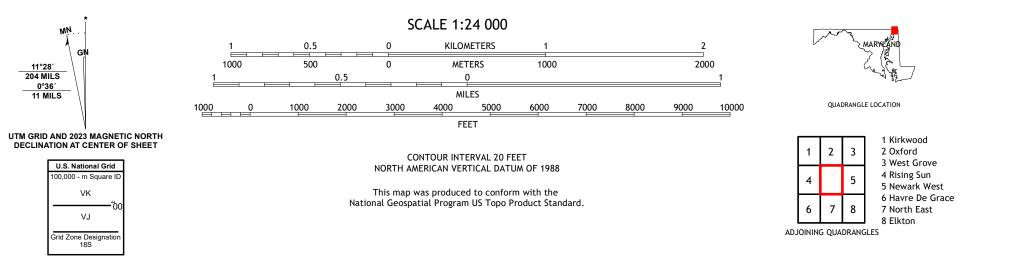
Produced by the United States Geological Survey North American Datum of 1983 (NAD83) World Geodetic System of 1984 (WGS84). Projection and 1 000-meter grid: Universal Transverse Mercator, Zone 18S This map is not a legal document. Boundaries may be generalized for this map scale. Private lands within government reservations may not be shown. Obtain permission before entering private lands.



MŅ.

11°28′ 204 MILS

0°36′ 11 MILS





BAY VIEW, MD, PA

2023

